Annual Listing of Projects Obligating Federal Funds

Federal Fiscal Year 2023

October 1, 2022 - September 30, 2023 St. Louis Metropolitan Area

December 2023





St. Louis Metropolitan Area For Federal Fiscal Year 2023

October 1, 2022 – September 30, 2023

Prepared By:



Gateway Tower
One Memorial Drive, Suite 1600
St Louis, Missouri 63102-2451

Published December 2023

Obligation Report for East-West Gateway Council of Governments

following pages.

As required by 23 CFR 450.334, Metropolitan Planning Organizations (MPOs) are required to publish a listing of projects for which federal funds were obligated in the previous fiscal year. The following report details projects that obligated federal funds in Madison, Monroe, and St. Clair Counties in Illinois, and Franklin, Jefferson, St. Charles, and St. Louis Counties and the City of St. Louis in Missouri. This report documents federal funds obligated by the Illinois Department of Transportation (IDOT), Missouri Department of Transportation (MoDOT), local public agencies, Bi-State Development/Metro, and Madison County Transit District (MCTD). By definition, 'obligated' means that federal funds were authorized and committed by the State or designated recipient, and authorized by the Federal Highway Administration (FHWA) or awarded as a grant by the Federal Transit Administration (FTA). In some cases, FHWA funds are transferred to FTA. Once they are transferred to FTA for a transit project, the funds are administered as FTA funds and take on all the requirements of the FTA program.

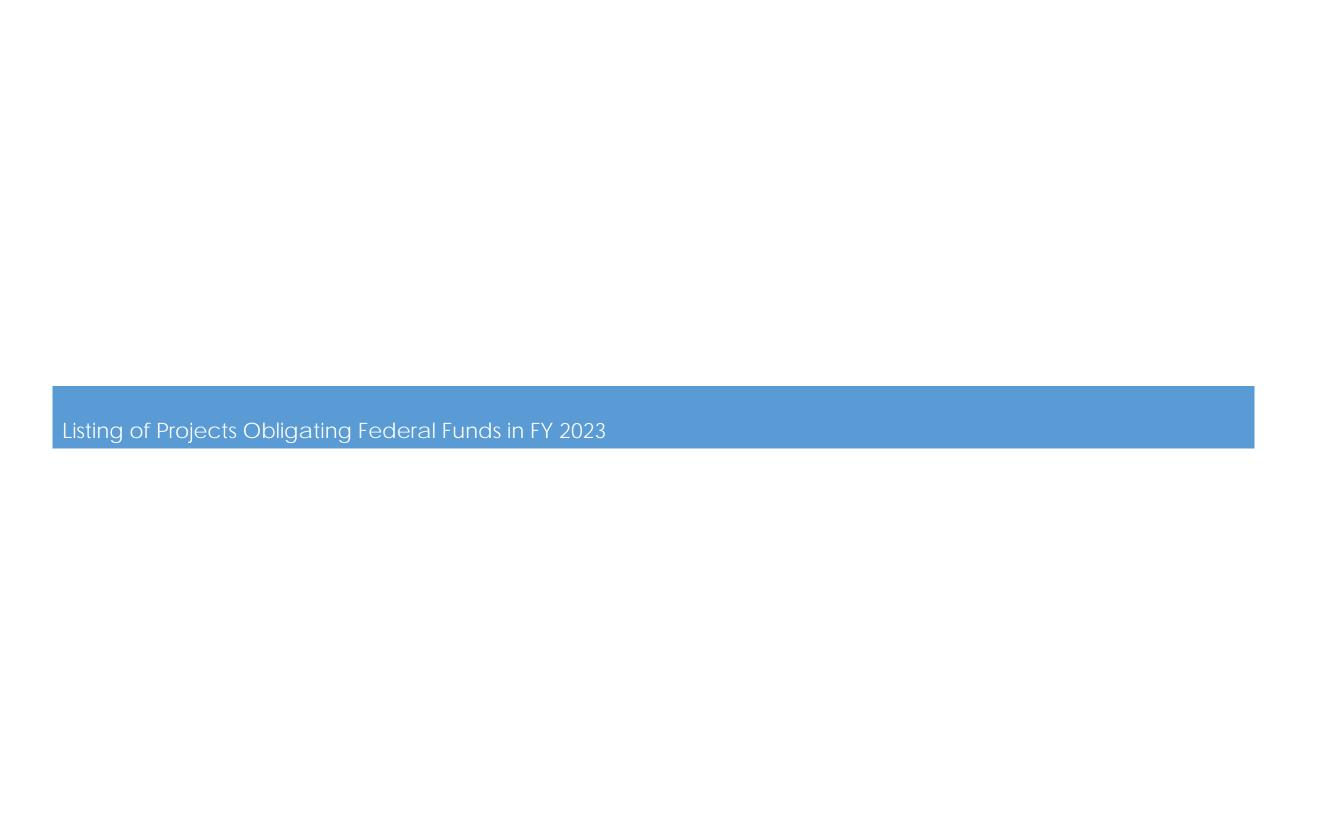
This report documents the flow of federal funds in the region for federal fiscal year 2023 (October 1, 2022 – September 30, 2023) and was compiled based on information received from partner agencies including MoDOT, FHWA-Illinois Division, Metro, and Madison County Transit District. Within each agency a unique identifier or sponsor number is given to a project.



The East-West Gateway area

Appendix A defines 23 CFR 450.334. Appendix B details Advance Construction projects in Illinois. Appendix C provides a graphic summary of obligations, including a breakdown of funding by agency.

The MPO identification number is called a TIP number. Projects can also be identified by the title and description of the improvements. These projects are listed on the



How to Read This Obligation Report

		Project Information							As Program	med in TIP	Actual Budg	get to Date	Obligation	Federal Funds
Sponsor	Title	Description	County	TIP#	Sponsor #	Bike Elements	Ped Elements	Length (Miles)	Total Project Cost	Total Federal Cost	Total Project Cost	Total Federal Cost	Federal Funds Obligated in FY 2023 (10/1/22 - 9/30/23)	Remaining
ARNOLD	TENBROOK ROAD/ FOX SCHOOLS EXIT	AT JEFFCO BLVD (US 61/67) - LEFT TURN LANES SIDEWALK - INTERSECTION IMPROVEMENT	- JEFFERSON	6624-16	CMAQ-5403(668)	N	Y	0.1	\$809,597	\$566,717	\$801,626	\$541,417	(\$25,301)	\$25,300

Project Information – This section gives background on the project

- 1. Sponsor Agency in charge of project
- 2. Title Project title
- 3. Description Details of location and/or type of improvement
- 4. County County in which project is located
- 5. TIP # East-West Gateway Council of Governments project identification number
- 6. Sponsor # Identification number given to project by Federal Highway Administration, IDOT, or MoDOT, or contract number for Metro or MCTD
- 7. Bike Elements Identifies projects that have bike elements such as bike lanes shared use paths, etc.
- 8. Pedestrian Elements Identifies projects that have pedestrian elements such as sidewalks, shared use paths, etc.
- 9. Length Project length in miles

As Programmed in TIP – This section shows how the project appeared in the Transportation Improvement Program

- 1. Total Project Cost Total estimated project cost as identified in Transportation Improvement Program
- 2. Total Federal Cost Estimated federal cost or share as identified in Transportation Improvement Program

Actual Budget to Date - This section details the actual costs for the project

- 1. Total Project Cost Actual costs incurred on project to date
- 2. Total Federal Cost Federal funds obligated to date

Federal Funds Obligated in FY 2023

1. Federal Funds Obligated – Federal funds obligated for project during federal fiscal year 2023 (October 1, 2022 – September 30, 2023). Negative amounts indicate deobligation or reduction of federal funds. De-obligation may occur if the project is under budget

Federal Funds Remaining – Difference between federal funds programmed in Transportation Improvement Program and actual amount of federal funds obligated

		Project Information							As Progra	nmed in TIP	Actual Bud	get to Date	Obligated	Federal Funds
Sponsor	Title	Description	County	TIP#	Sponsor #	Bike Elements	Ped Elements	Length (Miles)	Total Project Cost	Total Federal Cost	Total Project Cost	Total Federal Cost	Federal Funds Obligated in FY 2023 (10/1/22-9/30/23)	Remaining
ARNOLD	LONEDELL ROAD	MISSOURI STATE RD TO POMME RD - RESURFACING - SIDEWALK (6')	JEFFERSON	7172-25	STP-5445(602)	N	Υ	0.85	\$1,943,505.00	\$1,306,216.00	\$25,000.00	\$20,000.00	\$20,000.00	\$1,286,216.00
ARNOLD	POMME ROAD	LONEDELL RD TO ROCKVIEW LN - RECONSTRUCTION - SIDEWALK (5')	JEFFERSON	7231A-26	STP-5445(608)	N	Y	0.57	\$3,200,000.00	\$1,650,000.00	\$374,751.71	\$299,801.36	\$299,801.36	\$1,350,198.64
ARNOLD	RICHARDSON ROAD	AT OLD LEMAY FERRY RD - INTERSECTION REALIGNMENT - LEFT TURN LANE	JEFFERSON	7231B-23	CMAQ-5445(609)	N	N	0.10	\$824,770.00	\$659,816.00	\$98,995.07	\$73,600.00	\$73,600.00	\$586,216.00
BALLWIN	HOLLOWAY ROAD	MANCHESTER RD (MO 100) TO BAXTER RD - RESURFACING	ST. LOUIS	6813-19	STP-4939(608)	N	Υ	1.28	\$1,254,500	\$1,003,600	\$1,028,902	\$823,122	(\$7,901.41)	\$180,478.19
BRECKENRIDGE HILLS	ISOLDA AVENUE BRIDGE	OVER COLDWATER CREEK - REPLACE BRIDGE - SHOULDERS (4') - SIDEWALK (4')	ST. LOUIS	7104-22	STP-5609(617)	N	N	0.10	\$678,792.00	\$543,034.00	\$523,141.52	\$418,513.21	\$371,157.46	\$124,520.79
BRENTWOOD	DEER CREEK GREENWAY CONNECTOR	BRENTWOOD: MARSHALL-BRAZEAU;RUSSELL-BW- BREMERTON - SHARED USE PATH(12' BW,8' RUSS), SIDEWALK	ST. LOUIS	7154-22	TAP-5577(638)	Y	Y	0.94	\$1,400,262.00	\$1,000,000.00	\$2,206,426.95	\$1,000,000.00	\$932,000.00	\$0.00
BRENTWOOD	ROSALIE AVENUE SIDEWALK	BRENTWOOD BLVD TO MARY AVE - LIGHTING - SIDEWALK (5') ON SOUTH SIDE	ST. LOUIS	6815-19	STP-5577(637)	N	Υ	0.20	\$414,955.00	\$331,964.00	\$246,026.61	\$196,365.29	\$7,992.80	\$135,598.71
CHESTERFIELD	RIPARIAN TRAIL	AUGUST HILL DR TO OLD CHESTERFIELD RD - SHARED USE PATH (10')	ST. LOUIS	6866-18	TAP-5410(630)	Υ	Υ	0.90	\$1,535,655.00	\$998,175.00	\$1,210,470.01	\$762,212.67	\$110,480.81	\$235,962.33
CITIZENS FOR MODERN TRANSIT/BI-STATE	BUILDING TRANSIT RIDERSHIP	STL CITY AND STL COUNTY - EDUCATION & OUTREACH - EMPLOYER OUTREACH TWO YEAR PROGRAM	MULTI-COUNTY- M	7253-23	CMAQ-5456(619)	N	N	0.00	\$687,624.00	\$550,098.00	\$687,624.00	\$550,098.00	\$550,098.00	\$0.00
CLAYTON	BONHOMME AVE & MERAMEC AVE	BONHOMME: BRENTWOOD-HANLEY; MERAMEC: SHAW PARK DR TO - MARYLAND AVE - RESURFACING - CURB RAMPS	ST. LOUIS	6915-22	STP-5438(613)	N	Y	0.78	\$1,440,438.00	\$965,535.00	\$1,274,216.00	\$965,535.00	\$965,535.00	\$0.00
CREVE COEUR	NEW BALLAS ROAD, PHASE 1	OLIVE BLVD TO CRAIG RD - SLAB REPLACEMENT - DIAMOND GRIND - REPL. SIDEWALK (5')	ST. LOUIS	6940-22	STP-5561(611)	N	Y	0.46	\$1,350,000.00	\$960,000.00	\$1,546,159.00	\$960,000.00	\$816,000.00	\$0.00
CREVE COEUR	US 67	AT OLD OLIVE STREET RD - INTERSECTION IMPROVEMENTS	ST. LOUIS	7106-23 & 7106A-24	STP-5526(650) & 6S3521	Y	Y	0.10	\$2,040,500.00	\$1,164,200.00	\$544,651.28	\$337,884.98	\$229,059.34	\$826,315.02
DARDENNE PRAIRIE	STUMP ROAD	FEISE RD TO MO N - RECONSTRUCTION - SIDEWALKS (5') - LEFT TURN LN	ST. CHARLES	6941-21	STP-7302(682)	N	Υ	0.40	\$2,276,090.00	\$910,436.00	\$2,644,109.73	\$910,436.00	\$762,724.30	\$0.00
DARDENNE PRAIRIE	TOWN SQUARE ROAD	WINGHAVEN BLVD TO W CITY LIMIT (NEAR TECHNOLOGY) - RESURFACING	ST. CHARLES	7234-23	STP-5407(620)	N	N	1.33	\$904,518.00	\$723,614.00	\$84,892.21	\$67,839.00	\$67,839.00	\$655,775.00
DE SOTO	BOYD STREET SIDEWALK	MO 21 TO THOMAS ST - SIDEWALK (6')	JEFFERSON	7156-22	TAP-2202(604)	N	Y	0.72	\$420,509.00	\$286,304.00	\$462,765.00	\$286,304.00	\$286,304.00	\$0.00
DE SOTO	N. MAIN ST, PHASE 1	SKYLINE DR TO VALLEY PL - RESURFACING - SIDEWALK (6') - LIGHTING	JEFFERSON	6942-22	STP-2200(612)	N	Y	0.60	\$943,714.00	\$652,243.00	\$718,953.75	\$575,163.00	(\$58,113.40)	\$77,080.00
DELLWOOD	HUDSON/TRASK	HUDSON: W. FLORISSANT TO TRASK; TRASK: HUDSON TO CITY LIM - OVERLAY	ST. LOUIS	7178-23	STP-4901(649)	N	N	1.23	\$716,471.00	\$573,177.00	\$85,294.00	\$68,235.00	\$68,235.00	\$504,942.00
DES PERES	LINDEMANN ROAD	MANHATTAN AVE TO KIRKWOOD CITY LIMITS (S/O LILLIAN AVE) - RESURFACING - SIDEWALK (6')	ST. LOUIS	7108-22	STP-5555(616)	N	Y	0.23	\$399,151.00	\$319,322.00	\$74,858.11	\$59,886.49	\$28,000.00	\$259,435.51
EDMUNDSON	EDMUNDSON ROAD	NATURAL BRIDGE TO HOLMAN LN - RESURFACING - SIDEWALK (6') - LIGHTING	ST. LOUIS	6943-22	STP-5407(618)	N	Υ	0.60	\$806,529.00	\$557,428.00	\$730,656.00	\$557,428.00	\$557,428.00	\$0.00
EUREKA	ALLENTON BRIDGE, PHASE 1	OVER UNION PACIFIC RAILROAD - REPLACE BRIDGE - SHARED USE PATH (8')	ST. LOUIS	6898-22 & 6898A-19	STP-4901(644)	Υ	Υ	0.10	\$6,989,110.00	\$3,544,010.00	\$6,573,757.56	\$3,544,010.00	\$3,412,130.00	\$0.00
EWGCOG	2021 OBLIGATION FOR THE 2021 ANNUAL CPG AGREEMENT FOR EWG	N/A	ST. LOUIS	N/A	00FY521	N/A	N/A	N/A	N/A	N/A	\$3,329,447.87	\$2,663,558.30	(\$1,829,854.70)	N/A
EWGCOG	2024 OBLIGATION FOR THE 2024 ANNUAL CPG AGREEMENT FOR EWG	N/A	ST. LOUIS	N/A	00FY524	N/A	N/A	N/A	N/A	N/A	\$5,479,094.00	\$4,301,977.89	\$4,301,977.89	N/A
FENTON	LARKIN WILLIAMS ROAD	SOUTH HIGHWAY DR TO WOLFNER DR - RECONSTRUCTION - SIDEWALK (5')	ST. LOUIS	6944-21	STP-4989(615)	N	Υ	0.80	\$1,626,112.00	\$1,300,890.00	\$2,308,330.80	\$1,300,890.00	\$1,172,954.96	\$0.00

		Project Information							As Progran	nmed in TIP	Actual Bud	get to Date	Obligated	Federal Funds
Sponsor	Title	Description	County	TIP#	Sponsor #	Bike Elements	Ped Elements	Length (Miles)	Total Project Cost	Total Federal Cost	Total Project Cost	Total Federal Cost	Federal Funds Obligated in FY 2023 (10/1/22-9/30/23)	Remaining
FERGUSON	FLORISSANT ROAD	THOROUGHMAN AVE TO WOODSTOCK AVE - RESURFACING	ST. LOUIS	6920A-20	STP-5583(607)	N	N	1.50	\$980,500.00	\$784,400.00	\$981,880.51	\$784,400.00	\$45,173.67	\$0.00
FERGUSON	FROST AVENUE	FORD DR TO FLORISSANT RD - RESURFACING - CURB RAMPS	ST. LOUIS	6920B-20	STP-5583(608)	N	Y	0.50	\$427,968.00	\$342,374.00	\$409,096.46	\$327,277.16	\$19,478.40	\$15,096.84
FERGUSON	ROBERT AVENUE	N. FLORISSANT RD TO N. ELIZABETH AVE - RECONSTRUCT - UPGRADE SIDEWALKS (5')	ST. LOUIS	7179-23	STP-5583(610)	N	Υ	0.49	\$1,396,842.00	\$1,117,474.00	\$161,351.88	\$124,721.00	\$124,721.00	\$992,753.00
FERGUSON	S. DADE AVENUE	AIRPORT RD TO SUBURBAN AVE - RESURFACING - CURB RAMPS	ST. LOUIS	6945-21	STP-5583(609)	N	Υ	0.90	\$675,178.00	\$540,142.00	\$634,143.45	\$507,314.70	\$424,468.27	\$32,827.30
FESTUS	S. MILL STREET	MAIN ST TO VETERANS BLVD (MO A) - OVERLAY - LIGHTING - SIDEWALK (LEE TO N. CREEK - 5')	JEFFERSON	6908-22	STP-2608(604)	N	Y	0.60	\$728,275.00	\$496,432.00	\$747,946.19	\$496,432.00	\$61,427.00	\$0.00
FESTUS	W. MAIN STREET, PHASE 1	PARK AVE TO MILL ST - RESURFACING - SIDEWALKS (6') - LIGHTING	JEFFERSON	6946-22	STP-2600(613)	N	Y	0.40	\$901,478.00	\$623,052.00	\$1,039,010.50	\$623,052.00	\$623,052.00	\$0.00
FLORISSANT	MULLANPHY ROAD, PHASE 1	PATTERSON RD TO FERNBROOK DR - RESURFACING - SIDEWALK (5')VESPER TO FERNBROOK	ST. LOUIS	7181-23	STP-4901(650)	N	Y	0.45	\$826,000	\$660,800	\$210,304	\$58,400	\$58,400.00	\$602,400.00
FLORISSANT	N LAFAYETTE STREET	WASHINGTON ST TO US 67 - RESURFACING - BASE REPAIRS - ADD SIDEWALKS (5')	ST. LOUIS	6483-16	STP-5595(614)	N	Y	0.55	\$2,716,672.00	\$2,173,337.00	\$2,574,052.04	\$2,059,241.59	(\$0.01)	\$114,095.41
FLORISSANT	ROBINWOOD ELEM SCHOOL PED SIGNAL	AT DERHAKE - REPLACE SIGNAL	ST. LOUIS	6482-16	STP-5595(615)	N	Υ	0.10	\$140,028.00	\$112,022.00	\$127,398.54	\$101,919.27	(\$3,821.93)	\$10,102.73
FLORISSANT	RUE ST DENIS, PHASE 1	ST. FERDINAND ST TO N. LAFAYETTE ST - RESURFACING - SIDEWALK (5-6')	ST. LOUIS	6921-20	STP-5622(602)	N	Y	0.33	\$1,350,000.00	\$1,080,000.00	\$2,052,894.59	\$1,080,000.00	\$862,719.09	\$0.00
FLORISSANT	RUE ST. DENIS, PHASE 2	N. LAFAYETTE ST TO N. NEW FLORISSANT RD - RESURFACING - SIDEWALK (5-6')	ST. LOUIS	7111-22	STP-5622(603)	N	Y	0.27	\$1,049,000.00	\$839,200.00	\$178,213.71	\$76,000.00	\$76,000.00	\$763,200.00
FLORISSANT	ST. FERDINAND STREET	N HIGHWAY 67 TO ST. FERDINAND PARK - SIDEWALK (5')	ST. LOUIS	6727-18	STP-5622(601)	N	Y	0.17	\$205,937.00	\$156,750.00	\$189,085.19	\$151,268.15	(\$92.90)	\$5,481.85
FRANKLIN COUNTY	ELMONT ROAD	OVER LITTLE BOONE CREEK - REPLACE BRIDGE	FRANKLIN	6906-20	STP-6006(604)	N	N	0.10	\$830,716.00	\$664,571.00	\$996,405.95	\$664,571.00	\$20,369.80	\$0.00
FRANKLIN COUNTY	HENDRICKS ROAD BRIDGE	OVER NORTH FORK OF MERAMEC RIVER - REPLACE BRIDGE	FRANKLIN	6948-21	STP-5490(616)	N	N	0.10	\$928,010.00	\$668,650.00	\$571,702.48	\$457,361.99	(\$110,874.01)	\$211,288.01
FRANKLIN COUNTY	HUFF ROAD BRIDGE	OVER TRIBUTARY OF PIERCE CREEK - REPLACE BRIDGE	FRANKLIN	5187B-23	BRO-B036(32)	N	N	0.10	\$880,289.00	\$557,418.00	\$840,849.00	\$840,849.00	\$820,849.00	(\$283,431.00)
FRANKLIN COUNTY	LITTLE BOONE CREEK ROAD BRIDGE	OVER LITTLE BOONE CREEK - REPLACE BRIDGE - SHOULDERS (2')	FRANKLIN	7182A-24	STP-5489(613)	N	N	0.10	\$1,000,730.00	\$635,914.00	\$0.00	\$0.00	\$0.00	\$635,914.00
FRANKLIN COUNTY	LITTLE INDIAN CREEK ROAD BRIDGE	OVER GIRARD BRANCH OF INDIA - REPLACE BRIDGE - SHOULDERS (2')	FRANKLIN	7182B-23	STP-5489(614)	N	N	0.10	\$851,137.00	\$538,419.00	\$494,630.01	\$395,704.01	\$375,704.01	\$142,714.99
FRANKLIN COUNTY	LOCKHART ROAD BRIDGE	OVER LOGAN BRANCH - REPLACE BRIDGE	FRANKLIN	5187C-23	BRO-B036(33)	N	N	0.10	\$839,390.00	\$530,763.00	\$0.00	\$0.00	(\$25,000.00)	\$530,763.00
FRONTENAC	SPOEDE ROAD BRIDGE	OVER DEER CREEK - REPLACE BRIDGE - SIDEWALK (6')	ST. LOUIS	7184-23	STP-5503(609)	N	Y	0.10	\$852,950.00	\$682,360.00	\$15,000.00	\$12,000.00	\$12,000.00	\$670,360.00
GLENDALE	E. ESSEX AVENUE	SAPPINGTON RD TO DICKSON ST - RESURFACING - SIDEWALK (5')	ST. LOUIS	6949-21	STP-9901(653)	N	Y	0.40	\$973,213.00	\$778,570.00	\$183,846.30	\$147,077.04	\$38,600.00	\$631,492.96
GLENDALE	SAPPINGTON ROAD	MANCHESTER RD (MO 100) TO LOCKWOOD AVE - RESURFACING - CURB RAMPS	ST. LOUIS	7185-23	STP-5568(604)	N	Y	1.35	\$1,105,500.00	\$884,400.00	\$116,788.13	\$84,480.00	\$84,480.00	\$799,920.00
JEFFERSON COUNTY	ALLEN ROAD BRIDGE	OVER SANDY CREEK - REPLACE BRIDGE	JEFFERSON	6952A-21	STP-5403(695)	N	N	0.10	\$1,405,000.00	\$1,124,000.00	\$1,452,766.93	\$1,124,000.00	\$964,800.00	\$0.00
JEFFERSON COUNTY	ARMBRUSTER, DOSS HOLLOW, HARNESS BRIDGES	OVER HAVERSTICK, PLATTIN, TRIB HOCUM HOLLOW CREEKS - REPLACE BRIDGE	JEFFERSON	6913A-20	STP-5403(691)	N	N	0.10	\$2,368,882.00	\$1,849,505.00	\$3,159,003.65	\$1,849,505.00	\$1,492,466.68	\$0.00
JEFFERSON COUNTY	CHARTER CHURCH ROAD BRIDGE	OVER PLATTIN CREEK AT MITCH SWEET RD - BRIDGE REPLACEMENT	JEFFERSON	6730A-18	STP-5403(673)	N	N	0.09	\$1,130,810.00	\$904,648.00	\$1,129,248.47	\$903,398.79	(\$1,249.21)	\$1,249.21
JEFFERSON COUNTY	COMMERCE DRIVE BRIDGE	OVER BLACK CREEK - BRIDGE REPLACEMENT	JEFFERSON	5189E-23	BRO-B050(024)	N	N	0.10	\$955,345.00	\$604,276.00	\$50,000.00	\$50,000.00	\$50,000.00	\$554,276.00
JEFFERSON COUNTY	EAST ROCK CREEK ROAD	850' WEST OF GARY RD TO 150' WEST OF GARY RD - CURVE REALIGNMENT - SHOULDER	JEFFERSON	6821A-19	STP-5403(677)	N	N	0.13	\$440,600.00	\$352,480.00	\$514,429.23	\$352,480.00	\$71,967.12	\$0.00
JEFFERSON COUNTY	FLUCOM ROAD	HENCHER RD TO ATHENA SCHOOL RD - OVERLAY - SHOULDERS (4') - RUMBLESTRIPS	JEFFERSON	7187A-23	STP-5445(603)	N	N	1.65	\$1,706,722.00	\$1,215,200.00	\$187,722.86	\$96,000.00	\$96,000.00	\$1,119,200.00

		Project Information							As Progran	nmed in TIP	Actual Bud	get to Date	Obligated	Federal Funds
Sponsor	Title	Description	County	TIP#	Sponsor #	Bike Elements	Ped Elements	Length (Miles)	Total Project Cost	Total Federal Cost	Total Project Cost	Total Federal Cost	Federal Funds Obligated in FY 2023 (10/1/22-9/30/23)	Remaining
JEFFERSON COUNTY	GRAVOIS ROAD	450' N/O INDIAN SPRINGS RD TO DELLWOOD LN - RESURFACING - RESTRIPE FOR TWTL - SHARED USE PATH (8')	JEFFERSON	7113A-23	STP-5434(607)	Y	N	0.96	\$1,420,000.00	\$994,000.00	\$45,000.00	\$36,000.00	\$36,000.00	\$958,000.00
JEFFERSON COUNTY	HARMONY HILLS ROAD BRIDGE	OVER POMME CREEK - REPLACE BRIDGE	JEFFERSON	7187B-23	STP-5445(604)	N	N	0.10	\$827,436.00	\$661,949.00	\$219,074.06	\$120,000.00	\$120,000.00	\$541,949.00
JEFFERSON COUNTY	HIGH RIDGE BLVD SIDEWALK	CROSSROADS PLAZA ENT. TO PARK RD - SIDEWALK (7') - LIGHTING - XING AT COMMUNITY LN	JEFFERSON	7157-22	TAP-5445(601)	N	Y	0.86	\$1,786,818.00	\$1,079,370.00	\$2,451,352.45	\$1,079,370.00	\$1,079,370.00	\$0.00
JEFFERSON COUNTY	LAGUNA PALMA ROAD & MCGEHAN ROAD BRIDGES	OVER BOYD BRANCH & TRIBUTARY OF JOACHIM CREEK - REPLACE BRIDGES	JEFFERSON	6952C-21 & 6952CC-21	STP-5403(697)	N	N	0.10	\$2,131,266.00	\$1,696,000.00	\$2,463,233.32	\$1,696,000.00	\$1,377,600.00	\$0.00
JEFFERSON COUNTY	MT. OLIVE RD BRIDGE	OVER MCMULLEN BRANCH - REPLACE BRIDGE - SHOULDERS (4')	JEFFERSON	7113C-23	STP-5444(601)	N	N	0.10	\$1,172,100.00	\$937,680.00	\$1,231,807.80	\$937,680.00	\$916,960.00	\$0.00
JEFFERSON COUNTY	NEW SUGAR CREEK ROAD	MO 30 TO ST. LOUIS COUNTY LINE - OVERLAY	JEFFERSON	6821F-21	STP-5403(682)	N	N	0.84	\$228,500	\$182,800	\$132,138	\$105,710	(\$5,287.34)	\$77,089.79
JEFFERSON COUNTY	NORTHWEST BLVD	MO 30 TO SALINE RD - OVERLAY	JEFFERSON	6821G-21	STP-5403(683)	N	N	0.57	\$184,100.00	\$147,280.00	\$101,627.25	\$81,301.80	(\$6,246.66)	\$65,978.20
JEFFERSON COUNTY	OLD HIGHWAY M	GLENSTONE DR TO CHASTEEN LN - REALIGNMENT - SHOULDERS (4') - OVERLAY - RUMBLE STRIP	JEFFERSON	7187D-23	STP-5445(605)	N	N	0.70	\$1,680,214.00	\$1,279,040.00	\$161,413.57	\$80,000.00	\$80,000.00	\$1,199,040.00
JEFFERSON COUNTY	OLD LEMAY FERRY RD, PHASE 3	VOGEL RD TO SPRING FOREST RD - RECONSTRUCTION - SHOULDERS (5')	JEFFERSON	7113B-23	STP-5461(613)	N	N	0.55	\$1,833,200.00	\$1,099,920.00	\$158,571.42	\$111,000.00	\$79,500.00	\$988,920.00
JEFFERSON COUNTY	OLD LEMAY FERRY ROAD	0.42 MI. S/O REGENCY WOODS PL TO KNEFF RD - SAFETY IMPROVEMENTS - SHOULDERS (4') - HIGH FRICTION TREATMENT	JEFFERSON	6952E-21	STP-5461(611)	N	N	0.99	\$2,161,683.00	\$1,729,345.00	\$3,449,145.00	\$1,729,345.00	\$1,490,522.60	\$0.00
JEFFERSON COUNTY	ROUGGLY KIEPE ROAD BRIDGE	OVER TRIBUTARY TO SALINE CREEK - REPLACE BRIDGE	JEFFERSON	6821I-19	STP-5403(685)	N	N	0.10	\$720,800.00	\$576,640.00	\$623,957.47	\$499,166.12	(\$45,083.61)	\$77,473.88
JEFFERSON COUNTY	SALINE ROAD	NORTHWEST BLVD TO 400' S/O MEMORY LN - OVERLAY - SHOULDERS (4') - RUMBLE STRIPS - SIGNAGE	JEFFERSON	7113F-23	STP-5469(603)	N	N	0.98	\$1,424,800.00	\$997,360.00	\$225,000.00	\$180,000.00	\$180,000.00	\$817,360.00
JEFFERSON COUNTY	SECKMAN ROAD	AT MASTODON STATE PARK - REALIGN INTERSECTION - LEFT TURN LN - SHOULDERS (8')	JEFFERSON	6913E-20	STP-7202(604)	N	N	0.22	\$1,015,000.00	\$710,500.00	\$2,017,757.75	\$710,500.00	\$606,944.00	\$0.00
JEFFERSON COUNTY	SECKMAN ROAD, PHASE 2	700' W/O OUTER RD TO 400' E/O MASTODON PARK ENT SHOULDER (8') - OVERLAY - CURB & GUTTER - SAFETY IMPR.	JEFFERSON	6952G-21	STP-5461(612)	N	N	0.56	\$1,357,140.00	\$949,998.00	\$2,456,993.50	\$949,998.00	\$870,002.00	\$0.00
JEFFERSON COUNTY PORT AUTHORITY	MARINE VESSEL ENGINE REPOWER - 2023	REPOWER TWO MARINE VESSELS SERVING MISSISSIPPI - RIVER IN NON-ATTAINMENT AREA	MULTI-COUNTY- M	7205-23	CMAQ-5445(607)	N	N	0.00	\$816,288.00	\$408,144.00	\$816,288.00	\$408,144.00	\$408,144.00	\$0.00
JEFFERSON COUNTY PORT AUTHORITY	MARINE VESSEL ENGINE REPOWER - 2025	REPOWER ONE MARINE VESSEL SERVING MISSISSIPPI & - MISSOURI RIVER IN NON ATTAINMENT AREA	MULTI-COUNTY- M	7254-25	CMAQ-5445(615)	N	N	0.00	\$2,998,000.00	\$1,499,000.00	\$2,998,000.00	\$1,499,000.00	\$1,499,000.00	\$0.00
KIRKWOOD	GEYER ROAD, PHASE 2	WEST ADAMS AVE TO 50' N/O BIG BEND RD - RESURFACING - CURB RAMPS - RECONSTRUCT RD AT UP RRXING	ST. LOUIS	6917-22	STP-5502(609)	N	Y	1.15	\$1,780,446.00	\$1,139,635.00	\$1,501,922.95	\$1,139,635.00	\$1,139,635.00	\$0.00
KIRKWOOD	KIRKWOOD ROAD, PHASE 1	100' S/O SWAN AVE TO ADAMS AVE - RESURFACING - UPGRADE SIDEWALKS	ST. LOUIS	7114-22	STP-5502(611)	N	Υ	0.67	\$1,607,938.00	\$1,286,350.00	\$285,804.93	\$228,643.95	\$94,184.00	\$1,057,706.05
KIRKWOOD	LINDEMANN ROAD	DOUGHERTY FERRY RD TO DES PERES LIMIT (120' S/O MONTOUR) - RESURFACING - UPGRADE SIDEWALK (5') - BIKE LANE (5')	ST. LOUIS	7115-22	STP-5502(612)	Y	Y	0.67	\$1,687,171.00	\$1,349,737.00	\$245,050.00	\$196,040.00	\$100,000.00	\$1,153,697.00
KIRKWOOD	S. CLAY AVENUE	ADAMS AVE TO WOODBINE AVE - RAISED INTERSECTIONS - AT ARGONNE/JEFFERSON RESURFACING - UPGR SIDEWALKS (5')	ST. LOUIS	7188A-23	STP-5502(614)	N	Y	0.63	\$1,923,161.00	\$1,538,528.00	\$193,647.84	\$111,200.00	\$111,200.00	\$1,427,328.00
KIRKWOOD	S. KIRKWOOD RD, PHASE 2	W. MONROE AVE TO BNSF RR - RESURFACING - UPGRADE SIDEWALKS	ST. LOUIS	7188B-23	STP-5502(615)	N	Y	0.68	\$1,973,749.00	\$1,578,999.00	\$191,148.94	\$114,320.00	\$114,320.00	\$1,464,679.00

		Project Information							As Progran	nmed in TIP	Actual Bud	get to Date	Obligated	Federal Funds
Sponsor	Title	Description	County	TIP#	Sponsor #	Bike Elements	Ped Elements	Length (Miles)	Total Project Cost	Total Federal Cost	Total Project Cost	Total Federal Cost	Federal Funds Obligated in FY 2023 (10/1/22-9/30/23)	Remaining
KIRKWOOD	W. ESSEX AVENUE	KIRKWOOD RD (US 61/67) TO GEYER RD - RECONSTRUCTION - REPLACE SIDEWALKS (5') - BIKE LN	ST. LOUIS	6953-22	STP-5502(610)	Y	Y	0.51	\$2,107,000.00	\$1,517,600.00	\$267,000.00	\$213,600.00	\$213,600.00	\$1,304,000.00
LADUE	DIELMAN ROAD	Tamarack dr to ladue RD - resurfacing - Sidewalk (5')	ST. LOUIS	6954-22	STP-5627(605)	N	Y	0.50	\$1,375,911.00	\$992,729.00	\$1,523,920.65	\$992,729.00	\$916,729.00	\$0.00
LADUE	WARSON ROAD	AT CONWAY RD - TRAFFIC SIGNAL - LEFT TURN LANE	ST. LOUIS	7130-21	CMAQ-5529(615)	N	Y	0.10	\$971,900.00	\$777,520.00	\$0.00	\$0.00	(\$107,309.31)	\$777,520.00
LAKE SAINT LOUIS	FLASHING YELLOW ARROWS & SIGNAL IMPROVEMENTS	ALONG RONALD REAGAN DR, TECHNOLOGY DR, LAKE - SAINT LOUIS BLVD - UPGRADE SIGNAL CONTROLLERS	ST. CHARLES	7206-22	CMAQ-5418(623)	N	N	0.60	\$346,603.00	\$277,282.00	\$216,358.00	\$173,086.40	\$161,086.40	\$104,195.60
LAKE SAINT LOUIS	HAWKRIDGE TRAIL AND SOMMERS ROAD	at old highway N - Traffic Signal	ST. CHARLES	7131-22	CMAQ-5418(621)	N	Y	0.20	\$1,519,458.00	\$533,000.00	\$837,267.50	\$266,500.00	\$217,870.40	\$266,500.00
LAKE SAINT LOUIS	LAKE SAINT LOUIS BLVD ROUNDABOUT	AT VETERANS MEMORIAL PKWY & I-70 EB ON/OFF RAMPS - CONSTRUCT ROUNDABOUT - SIDEWALK (6')	ST. CHARLES	6822-19	6S3408	N	Y	0.70	\$1,917,049.00	\$1,250,000.00	\$384,555.77	\$230,733.63	(\$7,361)	\$1,019,266.37
LAKE SAINT LOUIS	LAKE SAINT LOUIS BLVD UPTOWN SIDEWALK	S/O VETERANS MEMORIAL PKWY TO SPILLWAY BRIDGE - SIDEWALKS (6')	ST. CHARLES	7159-22	TAP-5418(622)	N	Y	0.30	\$1,114,604.00	\$780,223.00	\$208,604.92	\$146,023.44	\$52,500.00	\$634,199.56
LAKE SAINT LOUIS	OLD HWY N	HAWK RIDGE TRL TO OLD FORESTER DR - RECONSTRUCTION, SIGNAL, ADD TWTL	ST. CHARLES	7101-20 & 7101B-22	STP-5418(620) & 6S3508	Υ	Υ	0.43	\$2,315,000.00	\$1,346,000.00	\$2,391,065.99	\$1,584,669.00	\$1,442,423.52	(\$238,669.00)
LAKE SAINT LOUIS	RONALD REAGAN DRIVE & HAWKS RIDGE TRAIL	REAGAN: I-64-MO N; HAWKS RIDGE: RIDGEWAY- MO N - RESURFACING - SIDEWALKS (5')	ST. CHARLES	6901-20	STP-5418(616)	N	Y	1.10	\$1,544,470.00	\$1,235,576.00	\$2,004,093.12	\$1,235,576.00	\$1,115,734.30	\$0.00
LAKE SAINT LOUIS	SOUTH LAKE SAINT LOUIS BLVD, PHASE 1	HAWK RIDGE CROSSING TO 300' S/O HAWK RIDGE CIRCLE - RESURFACE -TWTL - SHARED USE PATH (10') - SIDEWALK (5')	ST. CHARLES	7235-23	STP-5418(625)	Y	Y	0.40	\$2,568,729.00	\$1,500,000.00	\$298,446.73	\$175,000.00	\$175,000.00	\$1,325,000.00
LAKE SAINT LOUIS	TECHNOLOGY DRIVE	LAKE SAINT LOUIS BLVD TO TECHNOLOGY DR LOOP - RESURFACING - SIDEWALK(6') - SHARED USE PATH (8')	ST. CHARLES	7189-23	STP-5418(624)	Y	Y	1.00	\$1,811,650.00	\$1,449,320.00	\$155,981.89	\$120,000.00	\$120,000.00	\$1,329,320.00
MANCHESTER	HANNA ROAD	HANNAFIELD CT TO BIG BEND RD - MICROSURFACING - UPGRADE SIDEWALKS (5-6)	ST. LOUIS	7190-24	STP-5504(605)	N	Y	1.04	\$2,655,700	\$1,910,160	\$331,948	\$265,559	\$265,558.75	\$1,644,601.25
MANCHESTER	LA BONNE PARKWAY	BIG BEND RD TO CARMAN RD - RECONSTRUCTION - UPGRADE SIDEWALKS (5')	ST. LOUIS	7116-23	STP-5504(603)	N	Υ	1.20	\$2,537,600.00	\$1,098,740.00	\$2,968,133.60	\$1,098,740.00	\$1,098,740.00	\$0.00
MAPLEWOOD	GREENWOOD BOULEVARD	SUSSEX AVE TO CANTERBURY AVE - RECONSTRUCTION - SIDEWALK (6-12')	ST. LOUIS	7191-23	STP-9901(667)	N	Y	0.55	\$1,750,000.00	\$1,400,000.00	\$183,689.78	\$144,000.00	\$144,000.00	\$1,256,000.00
MARYLAND HEIGHTS	ADIE ROAD	US 67 (LINDBERGH BLVD) TO DORSETT RD - RECONSTRUCTION - SIDEWALKS (5') - REPLACE CULVERT	ST. LOUIS	6956-23	STP-5418(619)	N	Y	0.35	\$1,790,000.00	\$820,000.00	\$1,603,965.28	\$820,000.00	\$820,000.00	\$0.00
MODOT	ADELAIDE AVENUE (MO H)	INVOLVES BRIDGE A7165 - REHABILITATE BRIDGE	ST. LOUIS CITY	6990T-20	6S3429B	N	N	0.57	\$672,000.00	\$537,600.00	\$468,253.69	\$374,603.00	(\$29,528.58)	\$162,997.00
MODOT	I-170	AT WESTBOUND I-270 - BRIDGE REHABILITATION	ST. LOUIS	7171H-22	6I3535	N	N	0.47	\$1,569,000.00	\$1,412,100.00	\$2,163,676.09	\$236,574.32	(\$95,290.78)	\$1,175,525.68
MODOT	I-170	AT LADUE, GALLERIA, CLAYTON, BRENTWOOD & FOREST PARK PARKWAY - BRIDGE REHABILITATION	ST. LOUIS	7171U-22	613567	N	N	0.50	\$10,571,000.00	\$9,513,900.00	\$305,191.66	\$274,672.49	\$6,472.49	\$9,239,227.51
MODOT	I-255	I-55 TO THE MISSISSIPPI RIVER - PAVEMENT PRESERVATION TREATMENT	ST. LOUIS	7229S-23	SL0074	N	N	3.37	\$5,393,000.00	\$4,853,700.00	\$300,000.00	\$270,000.00	\$270,000.00	\$4,583,700.00
MODOT	I-255	OVER MISSISSIPPI RIVER (JEFFERSON BARRACKS BRIDGE) - BRIDGE REHABILITATION - INC. \$17,858,000 IDOT FUNDS	MULTI-STATE	6936L-19	6I3413	N	N	0.33	\$43,463,000.00	\$25,230,800.00	\$29,238,806.99	\$27,746,612.76	\$123,623.36	(\$2,515,812.76)
MODOT	I-270	AT I-55 & I-44 INTERCHANGES - BRIDGE REHABILITATION - BRIDGE PAINTING	ST. LOUIS	7171G-22	6I3534	N	N	0.85	\$12,846,000.00	\$11,561,400.00	\$13,884,965.82	\$12,420,166.49	\$3,114,123.02	(\$858,766.49)
MODOT	I-270	AT MO 180 & MO 370 (SLIDE REPAIR) - 180: REPLACE BRIDGE APPROACHES & GUARDRAIL	ST. LOUIS	7171X-22	6I3616	N	N	2.10	\$2,327,000.00	\$1,482,300.00	\$3,996,311.58	\$3,612,261.12	\$3,415,887.89	(\$2,129,961.12)

		Project Information							As Prograr	nmed in TIP	Actual Bud	get to Date	Obligated	Federal Funds
Sponsor	Title	Description	County	TIP#	Sponsor #	Bike Elements	Ped Elements	Length (Miles)	Total Project Cost	Total Federal Cost	Total Project Cost	Total Federal Cost	Federal Funds Obligated in FY 2023 (10/1/22-9/30/23)	Remaining
MODOT	I-270	AT RIVERVIEW BLVD - MODIFY INTERCHANGE (BRIDGES A1024 & A1025)	ST. LOUIS CITY	6853E-18	6I3020C	N	N	0.64	\$27,771,000.00	\$24,993,900.00	\$41,483,268.62	\$39,309,843.96	\$20,589.24	(\$14,315,943.96)
MODOT	I-270	BETWEEN I-44 AND I-55 - BRIDGE REHABILITATIONS	ST. LOUIS	7229C-23	SL0053	N	N	0.40	\$16,499,000.00	\$14,849,100.00	\$670,000.00	\$603,000.00	\$603,000.00	\$14,246,100.00
MODOT	I-270	MO AB TO 0.4 MI S/O MO 100 - PAVEMENT REPAIRS	ST. LOUIS	7216I-22	613653	N	N	3.96	\$630,000.00	\$567,000.00	\$2,205,898.67	\$1,985,308.82	\$238,499.63	(\$1,418,308.82)
MODOT	I-270	OVER MISSISSIPPI RIVER - BRIDGE IMPROVEMENTS - PAYMENT TO IDOT	MULTI-STATE	6446A-17	6I3264	N	N	0.90	\$112,963,000.00	\$101,666,700.00	\$190,000,000.00	\$25,380,007.91	\$25,380,007.91	\$76,286,692.09
MODOT	I-270	VARIOUS RAMP LOCATION IN THE ST LOUIS DISTRICT - ADD SIGNAGE AND STRIPING FOR WRONG WAY COUNTERMEASURES	ST. LOUIS	6990J-21	6I3471	N	N	38.78	\$573,000.00	\$515,700.00	\$386,364.83	\$384,663.79	\$42,272.59	\$131,036.21
MODOT	I-270/DUNN RD	I-270: MO 367 TO LILAC AVE; DUNN RD: MO 367 TO RIVERVIEW DR - BRIDGE REPLACEMENTS AND REHABILITATIONS, PAVEMENT RESURFACING, UPGRADE SIGN	ST. LOUIS	7227W-23	SL0021	N	N	6.09	\$32,721,000.00	\$29,448,900.00	\$3,426,202.16	\$2,704,573.94	\$2,704,573.94	\$26,744,326.06
MODOT	I-270/I-255/I-64/I-54	I-255/270 - ENTIRE LENGTH; I-64: 1ST-MS R; I-55 PARK-GRATIOT - REPLACEMENT OF STRUCTURAL STEEL SIGNS	ST. LOUIS	6991L-20	6I3481	N	N	39.80	\$5,117,000.00	\$4,605,300.00	\$4,872,889.81	\$4,617,422.65	\$3,467,559.75	(\$12,122.65)
MODOT	I-270/I-64	OVER CONWAY RD, I-270 RAMPS & LADUE RD (MO AB) - BRIDGE REPLACEMENT/REHABILITATION, PAVEMENT RPR.	ST. LOUIS	4414H-12	612090	N	N	0.25	\$29,660,000.00	\$26,694,000.00	\$43,301,712.52	\$30,080,926.55	\$30,024,863.43	(\$3,386,926.55)
MODOT	I-44	AT COLE ST - BRIDGE REHABILITATION	ST. LOUIS CITY	7171I-22	6I3536	N	N	0.49	\$1,145,000.00	\$1,030,500.00	\$0.00	\$0.00	(\$53,100.00)	\$1,030,500.00
MODOT	I-44	AT LINDBERGH BLVD, BERRY RD, AND ELM AVE - BRIDGE REHABILITATIONS	ST. LOUIS	7229B-23	SL0052	N	N	0.11	\$6,979,000.00	\$6,281,100.00	\$300,000.00	\$270,000.00	\$270,000.00	\$6,011,100.00
MODOT	I-44	MACKLIND AVE TO NEBRASKA AVE - BRIDGE REPLACEMENTS (OVERPASSES)	ST. LOUIS CITY	6991T-20	6S3443	N	N	6.59	\$37,237,000.00	\$29,789,600.00	\$2,021,000.00	\$1,616,800.00	\$1,616,800.00	\$28,172,800.00
MODOT	I-44 / 5TH ST/4TH ST/FOX CREEK	I-44: 0.5 MI W/O MO OO- WILLIAMS; 5TH: 6 FLAGS RD TO CENT; - 4TH: EOM-CENT; FC: 6FLG-EOM- RESURFACING & SIGNAL UPGR	MULTI-COUNTY- M	7171P-22	6I3568	N	N	11.66	\$8,513,000.00	\$7,661,700.00	\$14,584,592.42	\$179,210.18	(\$225,789.82)	\$7,482,489.82
MODOT	I-55	LINDBERGH BOULEVARD TO I-44 - PAVEMENT REHABILITATION	MULTI-COUNTY- M	6990Q-19	613427	N	N	11.03	\$22,617,000.00	\$20,355,300.00	\$2,789,990.59	\$2,510,991.53	\$876,591.53	\$17,844,308.47
MODOT	I-55	NORTH OF US 67 TO LOUGHBOROUGH - BRIDGE REHABILITATION (SEVEN BRIDGES) REMOVE DAYCARE PEDESTRIAN OVERPASS BR	MULTI-COUNTY- M	6705H-17	6I3187	N	N	4.51	\$31,714,000.00	\$28,542,600.00	\$45,568,105.24	\$43,249,735.30	\$7,222.29	(\$14,707,135.30)
MODOT	I-55	VIRGINIA TO ARSENAL - BRIDGE REHABILITATION (SEVEN BRIDGES)	ST. LOUIS CITY	6651V-16	6I3149	N	N	0.78	\$16,454,000	\$14,808,600	\$26,244,916	\$24,898,822	\$7,222.29	(\$10,090,222.45)
MODOT	I-55	WEBER RD AND LOUGHBOROUGH AVE - BRIDGE REHABILITATION	ST. LOUIS CITY	6991U-20	6S3442	N	N	0.20	\$11,326,000.00	\$10,193,400.00	\$1,327,725.31	\$1,062,180.24	\$1,062,180.24	\$9,131,219.76
MODOT	I-55/I-44/I-270	MATTIS AT I-55/ GEYER AT I-44/ CRAGWOLD AT I- 270/ 270 AT 44 - BRIDGE REHABILITATION	ST. LOUIS	7219I-22	6S3556	N	N	0.28	\$2,337,000.00	\$2,103,300.00	\$3,262,525.94	\$2,448,402.33	\$670,775.79	(\$345,102.33)
MODOT	I-55/US 67/MO A	I-55: MO M TO 1 MI S/O US 67; US 67: US 61 TO BUCK CREEK RD - MO A: COLLINS RD TO US 61; CAPACITY, PAVEMENT, IMPR.	JEFFERSON	6992HH-24	6I3526B	N	N	18.10	\$245,641,000.00	\$221,076,900.00	\$245,853,625.00	\$233,358,950.00	\$233,358,950.00	(\$12,282,050.00)
MODOT	I-64	AT I-270, NEW BALLAS RD & RAMPS TO NEW BALLAS RD - BRIDGE REHABILITATION	ST. LOUIS	6991M-20	6I3501	N	N	0.74	\$13,722,000.00	\$12,349,800.00	\$12,943,426.11	\$11,283,125.78	(\$492,515.44)	\$1,066,674.22
MODOT	I-64	AT LONG RD - BRIDGE REPLACEMENT	ST. LOUIS	7229Q-23	SL0070	N	N	0.07	\$2,557,000.00	\$2,045,600.00	\$200,000.00	\$180,000.00	\$180,000.00	\$1,865,600.00
MODOT	I-64	I-70 TO MO K - CAPACITY IMPROVEMENTS	ST. CHARLES	7220M-22	6I3033	N	N	9.99	\$43,968,000.00	\$39,454,200.00	\$3,134,564.63	\$2,821,108.17	\$2,821,108.17	\$36,633,091.83
MODOT	I-64	KINGSHIGHWAY TO JEFFERSON AVE - CONCEPTUAL ENGINEERING AND ASSET MANAGEMENT NEEDS	ST. LOUIS CITY	7171A-21	6I3585	N	N	2.68	\$1,643,000.00	\$1,478,700.00	\$1,621,896.00	\$1,540,801.20	\$94,818.55	(\$62,101.20)
MODOT	I-64	MO DD TO MO 94 - PAVEMENT REPAIRS	ST. CHARLES	6991E-20	613479	N	N	5.18	\$2,431,000.00	\$2,187,900.00	\$232.56	\$209.30	(\$134,790.70)	\$2,187,690.70

		Project Information							As Progran	nmed in TIP	Actual Bud	get to Date	Obligated	Federal Funds
Sponsor	Title	Description	County	TIP#	Sponsor #	Bike Elements	Ped Elements	Length (Miles)	Total Project Cost	Total Federal Cost	Total Project Cost	Total Federal Cost	Federal Funds Obligated in FY 2023 (10/1/22-9/30/23)	Remaining
MODOT	I-64	OVER THE MISSOURI RIVER - BRIDGE REHABILITATION	MULTI-COUNTY- M	7171J-23	6I3538	N	N	0.48	\$6,232,000.00	\$5,608,800.00	\$812,241.50	\$731,017.35	\$489,817.35	\$4,877,782.65
MODOT	I-64	SARAH STREET TO 21ST STREET - PAVEMENT RESURFACING UPGRADE GUARDRAIL AND ADA TRANSITION PLAN IMPROVEMENTS	ST. LOUIS CITY	7229L-23	SL0064	N	Y	2.09	\$1,198,000.00	\$1,078,200.00	\$96,000.00	\$86,400.00	\$86,400.00	\$991,800.00
MODOT	I-70	0.24 MILES W/O GOODFELLOW BLVD TO KINGSHIGHWAY - PAVEMENT RESURFACING/TREATMENT & UPGRADE GUARDRAIL	ST. LOUIS	7229T-23	SL0075	N	N	2.34	\$1,325,000.00	\$1,192,500.00	\$130,000.00	\$104,000.00	\$104,000.00	\$1,088,500.00
MODOT	I-70	AT BRYAN RD - BRIDGE REHABILITATION	ST. CHARLES	6990H-20	6S3488	N	N	0.11	\$2,947,000.00	\$2,357,600.00	\$2,679,798.27	\$2,160,015.91	\$1,954,415.91	\$197,584.09
MODOT	I-70	AT JAMES S MCDONNELL BLVD AND LAMBERT INTL BLVD - BRIDGE REPAIR (BRIDGE A4226 & A4282)	ST. LOUIS	6811S-18	613326	N	N	0.14	\$2,463,000.00	\$2,216,700.00	\$4,715,760.49	\$4,168,260.64	\$1,561,664.39	(\$1,951,560.64)
MODOT	I-70	AT MO 370 INTERCHANGE - BRIDGE REHABILITATION AND GUARDRAIL UPGRADES	ST. CHARLES	6990W-20	613494	N	N	0.56	\$3,616,000.00	\$2,893,000.00	\$4,460,309.92	\$4,030,962.84	(\$44,298.06)	(\$1,137,962.84)
MODOT	I-70	AT W FLORISSANT AVE - BRIDGE REPAIRS & FENCING	ST. LOUIS CITY	6992L-20	6S3545	N	N	0.11	\$276,000.00	\$220,800.00	\$150,258.68	\$120,206.94	\$70,508.94	\$100,593.06
MODOT	I-70	BRANCH ST TO SPRINGDALE AVE - BRIDGE REHABILITATION- 14 BRIDGES	MULTI-COUNTY- M	6807U-18	613338	N	N	0.53	\$4,019,000.00	\$3,215,200.00	\$3,236,528.26	\$2,920,566.69	(\$1,140,468.17)	\$294,633.31
MODOT	I-70	BRANCH STREET TO BIDDLE STREET - PAVEMENT RESURFACING	ST. LOUIS CITY	6990S-19	6I3424	N	N	1.48	\$2,360,000.00	\$2,124,000.00	\$2,929,316.57	\$2,666,934.95	(\$400,937.74)	(\$542,934.95)
MODOT	I-70	HANLEY TO BERMUDA ROAD - PAVEMENT REPAIRS	ST. LOUIS	6990N-19	6I3499	N	N	1.34	\$1,131,000.00	\$1,017,900.00	\$798,705.53	\$718,834.99	(\$41,711.63)	\$299,065.01
MODOT	I-70	LAKE SAINT LOUIS BLVD TO MO K - PAVEMENT RESURFACING	ST. CHARLES	6852L-18	6I3356	N	N	3.81	\$4,703,000.00	\$4,232,700.00	\$4,356,510.02	\$3,935,458.72	\$341,863.73	\$297,241.28
MODOT	I-70	MISSOURI RIVER TO EAST OF HANLEY RD - CORRIDOR IMPROVEMENTS	ST. LOUIS	7216L-22	6I3660	N	N	1.20	\$4,000,000.00	\$3,600,000.00	\$6,117,276.96	\$5,505,549.26	\$1,905,549.26	(\$1,905,549.26)
MODOT	I-70	MO 180 TO SPRINGDALE AVE - PAVEMENT RESURFACING	ST. LOUIS	7216F-22	6I3647	N	N	5.00	\$8,983,000.00	\$8,084,700.00	\$15,435,653.59	\$13,977,827.14	\$13,707,827.14	(\$5,893,127.14)
MODOT	I-70	MO K TO 0.28 MI E/O OF MID RIVERS MALL DR - PAVEMENT RESURFACING	ST. CHARLES	7171W-22	6I3613	N	N	4.61	\$4,696,000.00	\$4,226,400.00	\$3,092,400.22	\$2,853,886.75	\$2,593,786.75	\$1,372,513.25
MODOT	I-70	ST. CHARLES COUNTY, ST. LOUIS COUNTY, AND ST. LOUIS CITY - STRIPING UPGRADES	MULTI-COUNTY- M	7220T-22	SL0003	N	N	49.80	\$422,000	\$379,800	\$509,510	\$458,559	(\$82,308.94)	(\$78,758.77)
MODOT	I-70	VARIOUS OVERPASSES B/W N. HANLEY & MADISON STREET - BRIDGE REHABILITATION, PAVEMENT REPAIRS	MULTI-COUNTY- M	6990V-19	6S3429	N	N	0.53	\$2,387,000.00	\$1,909,600.00	\$2,794,877.15	\$2,241,173.75	\$31,908.16	(\$331,573.75)
MODOT	I-70	W/O KINGSHIGHWAY TO W/O BRANCH ST - PAVEMENT RESURFACING	ST. LOUIS CITY	6807S-18	6I3257	N	N	3.93	\$7,558,000.00	\$6,802,200.00	\$9,251,753.05	\$8,383,366.45	(\$156,412.92)	(\$1,581,166.45)
MODOT	I-70	WENTZVILLE PKWY TO W/O I-64/US 61 ROAD REALIGNMENT - ADD LANES	ST. CHARLES	5905-13	6I0624	N	N	1.18	\$43,293,000.00	\$38,963,700.00	\$59,611,622.08	\$10,625,700.37	\$277,059.37	\$28,337,999.63
MODOT	I-70/I-70 OUTER ROAD	MO K TO SPENCER CREEK BRIDGE REHABILITATION	ST. CHARLES	6990E-20	6I3490	N	N	0.16	\$10,819,000.00	\$8,655,200.00	\$23,258,219.64	\$21,779,721.85	\$21,287,421.85	(\$13,124,521.85)
MODOT	MO 100	GASCONADE COUNTY LINE TO MO KK - PAVEMENT PRESERVATION TREATMENT	FRANKLIN	7217I-22	6P3605	N	N	27.13	\$613,000.00	\$490,400.00	\$624,997.82	\$499,998.24	(\$173,128.30)	(\$9,598.24)
MODOT	MO 100	MO 141 TO NEW BALLAS ROAD - PAVEMENT REHABILITATION. INVOLVES BRIDGES A0960, A5016, F0181, F0182	ST. LOUIS	6798T-18	6P3274	N	N	3.40	\$24,791,000.00	\$22,311,900.00	\$3,201,511.00	\$2,561,208.79	\$1,120,426.08	\$19,750,691.21
MODOT	MO 100	MO M TO OLD HIGHWAY 100 - BRIDGE REHABILITATION	FRANKLIN	7229I-23	SL0060	N	N	0.65	\$1,232,000.00	\$985,600.00	\$80,000.00	\$64,000.00	\$64,000.00	\$921,600.00
MODOT	MO 100	WASHINGTON CROSSING TO E/O FIFTH STREET - PAVEMENT RESURFACING, UPGRADE GUARDRAIL AND UPGRADE PEDESTRIAN FACILITIES	FRANKLIN	7216Y-22	6P3561	N	Y	1.97	\$2,029,000.00	\$1,623,200.00	\$3,047,652.37	\$66,961.89	\$26,961.89	\$1,556,238.11

		Project Information							As Progran	nmed in TIP	Actual Bud	get to Date	Obligated	Federal Funds
Sponsor	Title	Description	County	TIP#	Sponsor #	Bike Elements	Ped Elements	Length (Miles)	Total Project Cost	Total Federal Cost	Total Project Cost	Total Federal Cost	Federal Funds Obligated in FY 2023 (10/1/22-9/30/23)	Remaining
MODOT	MO 100	YEATES RD TO MO KK; ON MO YY FROM MO 185 TO MO A; - PAVEMENT PRESERVATION TREATMENT; POTENTIALLY ON MO 185 FROM MO 100 TO MO 50	FRANKLIN	7230B-23	SL0085	N	N	28.63	\$772,000.00	\$617,600.00	\$747,707.44	\$635,551.32	\$635,551.32	(\$17,951.32)
MODOT	MO 100 (WESTBOUND)	AT I-270 & DES PERES ROAD - BRIDGE REHABILITATION	ST. LOUIS	7216N-22	6P3274B	N	N	0.33	\$1,509,000.00	\$1,207,200.00	\$318,253.76	\$254,603.00	\$85,003.00	\$952,597.00
MODOT	MO 109	AT MO CC (WILD HORSE CREEK RD)/S. EATHERTON RD - ROUNDABOUT	ST. LOUIS	6852I-18 & 6979B-20	6S3351	N	N	0.42	\$4,099,000.00	\$3,278,000.00	\$8,992,205.58	\$7,168,588.17	\$6,096,112.64	(\$3,890,588.17)
MODOT	MO 115	I-170 TO HANLEY RD - PAVEMENT, DRAINAGE, SIGNAL, & ADA WORK	ST. LOUIS	6936G-19	6S3417	N	Υ	1.26	\$7,279,000.00	\$5,823,200.00	\$1,209,969.57	\$967,975.65	\$657,251.77	\$4,855,224.35
MODOT	MO 115	ST. LOUIS CITY LIMITS TO I-70 - PAVEMENT RESURFACING & SAFETY IMPROVEMENTS	ST. LOUIS CITY	6807T-18	6S3258	N	N	4.85	\$4,878,000.00	\$4,390,100.00	\$4,112,857.93	\$4,005,039.87	\$69,657.73	\$385,060.13
MODOT	MO 141	0.1 MILES N/O ST LUKES HOSPITAL RD TO I-64 - PAVEMENT RESURFACING	ST. LOUIS	7229W-23	SL0078	N	N	0.94	\$450,000.00	\$360,000.00	\$40,000.00	\$32,000.00	\$32,000.00	\$328,000.00
MODOT	MO 141	AT CASINO CENTER DRIVE INTERSECTION - DRAINAGE UPGRADES	ST. LOUIS	7227S-23	SL0017	N	N	0.30	\$350,000.00	\$280,000.00	\$409,600.00	\$32,000.00	\$32,000.00	\$248,000.00
MODOT	MO 141	AT I-64 INTERCHANGE - IMPROVEMENTS TO OFF RAMPS	ST. LOUIS	7256-23 & 7256A-25	SL0121	N	N	0.20	\$2,470,800.00	\$1,976,640.00	\$213,000.00	\$170,400.00	\$170,400.00	\$1,806,240.00
MODOT	MO 141	RIDER TRAIL SOUTH TO SOUTH RIVERPORT DR - PAVEMENT RESURFACING	ST. LOUIS	7228D-23	SL0028	N	N	1.40	\$2,161,000.00	\$1,728,800.00	\$290,000.00	\$232,000.00	\$232,000.00	\$1,496,800.00
MODOT	MO 141 (NB)	AT MO 364 - COMBINE W TIP# 6845A - LENGTHEN RIGHT TURN LANE TO EB/WB MO 364 RAMP	ST. LOUIS	6845-19	6P3188B	N	N	0.80	\$1,325,938.00	\$1,060,750.00	\$1,906,413.89	\$1,525,131.15	\$167,391.19	(\$464,381.15)
MODOT	MO 141 (WOODS MILL ROAD)	N/O MO AB TO MO 340 - ADD LANES; REALIGN	ST. LOUIS	3271-07 & 3271A-09	6U0807	N	N	2.70	\$99,858,000.00	\$89,219,200.00	\$87,357,366.09	\$80,069,224.28	(\$66,032.52)	\$9,149,975.72
MODOT	MO 21	CHRISTOPHER PKWY TO TREE RIDGE TRAIL IN HILLSBORO - ADD TWO WAY LEFT TURN LANE	JEFFERSON	6936E-19	6P3242B	N	N	0.65	\$1,487,000.00	\$1,338,300.00	\$1,919,987.09	\$1,732,612.75	\$83,681.19	(\$394,312.75)
MODOT	MO 21	MO 30 TO MERAMEC RIVER - RESURFACING, ADA TRANSITION PLAN, SIGNAL IMPR	ST. LOUIS	6798R-18	6S3283	N	Υ	8.18	\$22,068,000.00	\$17,654,400.00	\$2,301,302.02	\$1,841,041.61	\$580,316.23	\$15,813,358.39
MODOT	MO 21	VARIOUS LOCATIONS - BRIDGE REHABILITATIONS A2941, A2942, A2943, A2944, A2945, A2956, A2957, A29	JEFFERSON	6806N-18	6P3288	N	N	0.85	\$13,885,000.00	\$11,108,000.00	\$17,510,557.94	\$674,141.72	(\$495,348.60)	\$10,433,858.28
MODOT	MO 30	MO 141 TO ST LOUIS CITY LIMITS - PAVEMENT RESURFACING	ST. LOUIS	7229Y-23	SL0081	N	N	9.12	\$5,835,000.00	\$4,668,000.00	\$350,000.00	\$280,000.00	\$280,000.00	\$4,388,000.00
MODOT	MO 30	OVER THE MERAMEC RIVER - BRIDGE REHABILITATION	ST. LOUIS	7219F-22	6S3532	N	N	0.25	\$4,869,000.00	\$4,382,100.00	\$6,365,586.64	\$5,410,748.68	\$283,843.04	(\$1,028,648.68)
MODOT	MO 340	I-270 TO END OF STATE MAINTENANCE (UCITY) - PAVEMENT RESURFACING	ST. LOUIS	7229U-23	SL0076	N	N	7.71	\$6,257,000	\$5,005,600	\$300,000	\$240,000	\$240,000.00	\$4,765,600.00
MODOT	MO 340	N. SPOEDE RD TO OLD OLIVE STREET RD - EXTEND LEFT TURN BAYS - COMBINE W TIP# 6930AA	ST. LOUIS	6930A-20 & 6930AA-20	6S3430	N	N	0.13	\$1,109,000.00	\$814,400.00	\$1,774,326.38	\$1,425,980.29	(\$20,086.98)	(\$611,580.29)
MODOT	MO 364	AT MO 141 - DUAL LEFT AT WB OFF RAMP - COMB W TIP# 6846A - DUAL LFT/RT TURN LN ON EB OFF RAMP & EXTEND MERGE	ST. LOUIS	6846-19 & 6846A-18	6P3188C	N	N	1.50	\$3,422,000.00	\$2,737,600.00	\$3,769,733.40	\$3,088,671.38	(\$248,873.47)	(\$351,071.38)
MODOT	MO 364	AT MO K - PAVEMENT REPAIR	ST. CHARLES	7229E-23	SL0056	N	N	0.50	\$893,000.00	\$714,400.00	\$598,651.32	\$10,853.45	\$10,853.45	\$703,546.55
MODOT	MO 364	BETWEEN ON AND OFF RAMPS OF I-64 - MEDIAN BARRIER IMPROVEMENTS - BRIDGE A6120	ST. CHARLES	6990A-20	6P3482	N	N	0.34	\$244,000.00	\$219,600.00	\$548,262.40	\$519,650.04	\$35,832.50	(\$300,050.04)
MODOT	MO 364	I-270 RAMP TO BENNINGTON PLACE - DRAINAGE UPGRADES	ST. LOUIS	7230G-22	SL0093	N	N	0.00	\$455,000.00	\$364,000.00	\$343,615.36	\$188,000.00	\$188,000.00	\$176,000.00
MODOT	MO 366	AT WESTBOUND ON RAMP AT I-44 - BRIDGE IMPROVEMENTS (BRIDGE A1008)	ST. LOUIS	6705Z-17	6S3181	N	N	0.15	\$6,134,000.00	\$4,907,000.00	\$3,920,095.34	\$3,177,150.03	\$273,477.31	\$1,729,849.97

		Project Information							As Progran	nmed in TIP	Actual Bud	get to Date	Obligated	Federal Funds
Sponsor	Title	Description	County	TIP#	Sponsor #	Bike Elements	Ped Elements	Length (Miles)	Total Project Cost	Total Federal Cost	Total Project Cost	Total Federal Cost	Federal Funds Obligated in FY 2023 (10/1/22-9/30/23)	Remaining
MODOT	MO 367	HALLS FERRY CIRCLE TO I-70 - PAVEMENT RESURFACING UPGRADE PEDESTRIAN FACILITIES	ST. LOUIS CITY	6798J-18	6S3279	N	Y	2.16	\$2,700,605.00	\$2,160,484.00	\$244,312.04	\$195,449.63	(\$1,858,008.07)	\$1,965,034.37
MODOT	MO 367	US 67 TO MALINE CREEK - BRIDGE DECK SEALING (NINE BRIDGES)	ST. LOUIS	6807Z-18	6P3308	N	N	0.40	\$2,556,000.00	\$2,044,800.00	\$1,856,077.52	\$1,533,900.81	\$8,057.59	\$510,899.19
MODOT	MO 47	MO 100 TO I-44 - CORRIDOR IMPROVEMENTS	FRANKLIN	7218-22	6P3661	N	N	12.60	\$2,200,000.00	\$1,760,000.00	\$3,015,059.24	\$2,234,605.25	\$2,234,605.25	(\$474,605.25)
MODOT	MO 47/ MO WW/ OR 44	MO 47: MO 30-MO FF; MO WW: MO H TO MO Y; - OR 44 (HOGAN RD): EOM TO VIADUCT ST UPGRADE GUARDRAIL	FRANKLIN	7220N-22	6P3665	N	N	30.00	\$615,000.00	\$492,000.00	\$526,995.01	\$482,179.36	\$17,636.64	\$9,820.64
MODOT	MO 79	AT TR HUGHES - GREEN T INTERSECTION	ST. CHARLES	6992P-20 & 7133-23	6P3555	N	N	0.10	\$2,422,000.00	\$1,224,000.00	\$4,244,280.87	\$3,483,303.49	\$1,193,445.42	(\$2,259,303.49)
MODOT	MO 79	LINCOLN CO LINE TO DIVIDED PAVEMENT (N/O SALT RIVER RD) - PAVEMENT PRESERVATION TREATMENT	ST. CHARLES	6991G-20	6P3483	N	N	9.04	\$3,100,000.00	\$2,480,000.00	\$4,062,172.49	\$3,090,031.52	\$868,922.75	(\$610,031.52)
MODOT	MO 79	OVER I-70 - BRIDGE REHABILITATION	ST. CHARLES	7216U-21	6P3548	N	N	0.06	\$4,093,000.00	\$3,274,400.00	\$4,742,755.74	\$3,661,634.27	\$3,661,634.27	(\$387,234.27)
MODOT	MO 94	AT THREE BRIDGES - BRIDGE REHABILITATION (A7189, A7871, AND A7866)	ST. CHARLES	6811G-18	6S3317	N	N	0.10	\$1,041,000.00	\$832,800.00	\$391,109.25	\$312,887.40	\$18,941.48	\$519,912.60
MODOT	MO 94	SHERMAN DR TO PRALLE LN - WIDEN TO SIX LANES	ST. CHARLES	7122B-23	6S3600	N	N	1.20	\$2,407,350.00	\$1,203,675.00	\$2,404,343.08	\$1,202,171.54	\$99,924.79	\$1,503.46
MODOT	МО А	OLD HIGHWAY 21 TO E/O COLLINS DR - PAVEMENT RESURFACING - GUARDRAIL UPGR, TURN LN AT HARR. LAKE, MORGAN, GLEN OAK, BURN TREE	JEFFERSON	6806I-18	6S3292	N	N	8.90	\$7,635,000.00	\$6,108,000.00	\$4,428,194.25	\$3,716,951.80	\$179,721.61	\$2,391,048.20
MODOT	MO AA	MO TT TO THE END OF STATE MAINTENANCE - PAVEMENT RESURFACING	JEFFERSON	7220D-22	6S3629	N	N	4.42	\$1,560,000.00	\$1,248,000.00	\$1,445,424.14	\$1,169,612.71	(\$141,783.96)	\$78,387.29
MODOT	MO AF	MO 185 & I-44 RAMPS IN SULLIVAN - ADDING SIGNALS AND LIGHTING	FRANKLIN	6892O-19	6S3402	N	N	0.13	\$1,084,000.00	\$867,200.00	\$1,222,600.51	\$532,513.01	(\$7,949.69)	\$334,686.99
MODOT	MO CC	MO 109 TO I-64 - PAVEMENT RESURFACING	ST. LOUIS	7219E-22	6S3493	N	N	3.86	\$3,787,000.00	\$3,029,600.00	\$4,144,746.38	\$3,055,344.47	\$587,820.39	(\$25,744.47)
MODOT	MO D	CULVERT REPLACEMENT - 0.4 MILES E/0 MO T	ST. CHARLES	7220V-22	SL0004	N	N	0.02	\$689,000.00	\$551,200.00	\$1,415,556.07	\$1,141,375.98	\$1,081,375.98	(\$590,175.98)
MODOT	MO D	ST LOUIS CITY LIMITS TO TUCKER BLVD - PAVEMENT RESURFACING	ST. LOUIS CITY	6990U-20	6S3438	N	N	5.75	\$5,377,000.00	\$4,301,600.00	\$211,114.61	\$168,891.68	\$158,491.68	\$4,132,708.32
MODOT	MO D	US 67 TO I-170 - PAVEMENT RESURFACING	ST. LOUIS	7228C-23	SL0027	N	N	3.19	\$4,260,000.00	\$3,408,000.00	\$400,000.00	\$320,000.00	\$320,000.00	\$3,088,000.00
MODOT	MO D	WEST OF PENNSYLVANIA AVE TO ST LOUIS CITY LIMITS - PAVEMENT RESURFACING AND ADA TRANSITION PLAN IMPROVEMENTS	ST. LOUIS	7227K-23	6S3215B	N	Y	1.42	\$5,907,000.00	\$4,725,600.00	\$1,100,000.00	\$880,000.00	\$880,000.00	\$3,845,600.00
MODOT	MO E	AT JOACHIM CREEK (NEAR PLATTIN ST IN DE SOTO) - EROSION CONTROL	JEFFERSON	6788J-18	6S3090C	N	N	0.06	\$848,000	\$678,400	\$264,579	\$211,663	(\$30,241.86)	\$466,736.53
MODOT	MO F	MO D IN NEW MELLE TO MO 94 NEAR DEFIANCE - PAVEMENT RESURFACING & ADDING SHOULDERS	ST. CHARLES	6798Y-18	6S3300	N	N	10.33	\$7,685,000.00	\$6,148,000.00	\$6,169,759.83	\$5,633,342.03	\$114,685.97	\$514,657.97
MODOT	мо н	ADELAIDE AVE TO W/O RIVERVIEW DR/ HALL ST - PAVEMENT RESURFACING	ST. LOUIS CITY	6798H-18	6S3278	N	N	3.43	\$6,669,000.00	\$5,335,200.00	\$452,049.32	\$361,639.45	\$361,639.45	\$4,973,560.55
MODOT	мо м	AT ST LUKE'S CHURCH RD AND MOSS HOLLOW RD - ADD J-TURNS	JEFFERSON	6991A-19	6S3432	N	N	1.22	\$1,764,000.00	\$1,587,600.00	\$5,489,641.39	\$166,707.24	\$9,207.24	\$1,420,892.76
MODOT	мо м	MO P TO MO 79 - PAVEMENT RESURFACING & REPAIR	ST. CHARLES	6991I-20	6S3486	N	N	1.00	\$597,000.00	\$477,600.00	\$521,687.80	\$417,349.80	\$385,349.80	\$60,250.20
MODOT	MO N	DUNN RD TO THROUGHMAN AVE - RESURFACING ADA TRANSITION PLAN UPGRADES	ST. LOUIS	6992F-20	6S3519	N	Y	1.71	\$5,856,000.00	\$4,684,800.00	\$1,931,342.85	\$1,545,074.28	\$52,000.00	\$3,139,725.72
MODOT	MO N	HAWKESBURY DR TO MO 115 - PAVEMENT RESURFACING & ADA TRANSITION PLAN IMPR.	ST. LOUIS	6992W-21	6S3599	N	Y	1.90	\$7,551,000.00	\$6,040,800.00	\$745,045.53	\$601,781.30	\$201,781.30	\$5,439,018.70
MODOT	MO V	MO 94 TO END OF STATE MAINTENANCE - REBUILD PAVEMENT AND REPLACE SIGNING	ST. CHARLES	6991J-20	6S3487	N	N	4.05	\$1,334,000.00	\$1,067,200.00	\$2,017,720.74	\$1,619,053.58	\$1,619,053.58	(\$551,853.58)

		Project Information							As Progran	nmed in TIP	Actual Bud	get to Date	Obligated	Federal Funds
Sponsor	Title	Description	County	TIP#	Sponsor #	Bike Elements	Ped Elements	Length (Miles)	Total Project Cost	Total Federal Cost	Total Project Cost	Total Federal Cost	Federal Funds Obligated in FY 2023 (10/1/22-9/30/23)	Remaining
MODOT	МО У	FLATWOODS ROAD TO MO 79 - PAVEMENT TREATMENT	ST. CHARLES	7219P-22	6S3607	N	N	6.00	\$1,506,000.00	\$1,204,800.00	\$1,019,451.07	\$815,560.79	\$815,560.79	\$389,239.21
MODOT	мо ү	OVER CEDAR FORK CREEK - BRIDGE REPLACEMENT	FRANKLIN	5305D-11	6S2319	N	N	0.22	\$1,796,000.00	\$1,448,000.00	\$559,047.82	\$447,238.25	\$239,238.25	\$1,000,761.75
MODOT	OR 55	VOGEL RD TO END OF MAINT; IMPER. MAIN: OR 55 TO OLD STATE RD - RESURFACING, GUARDRAIL, ADA TRANSITION PLAN	JEFFERSON	6936A-19	6S3421	N	Y	4.59	\$1,199,000.00	\$959,200.00	\$1,832,334.63	\$1,503,952.47	(\$7,693.38)	(\$544,752.47)
MODOT	OR 70	W/O EXECUTIVE CENTRE PKWY TO CAVE SPRINGS RD - PAVEMENT REHABILITATION	ST. CHARLES	7220Q-22	6S3667	N	N	1.10	\$565,000.00	\$452,000.00	\$343,368.91	\$232,690.32	\$232,690.32	\$219,309.68
MODOT	OR I-44	DISCONNECTED SECTIONS B/W ANTIRE & YARNELL RD - PAVEMENT RESURFACING & ADA TRANS. PLAN IMPR.	ST. LOUIS	6991B-20	6S3476	N	Y	7.86	\$4,958,000.00	\$3,966,400.00	\$4,603,869.84	\$2,463,214.27	(\$995,291.45)	\$1,503,185.73
MODOT	SIGNAL REPLACEMENTS	MO EE - MO 115 TO MO 180, MO U AT BURRWOOD - I-70 RAMP/E TAYLOR AT WEST FLORISSANT	MULTI-COUNTY- M	7171T-22	6I3576	N	N	0.24	\$1,875,000.00	\$1,500,000.00	\$2,774,849.21	\$2,634,259.54	\$2,499,259.54	(\$1,134,259.54)
MODOT	US 50	E/O PROGRESS PKWY TO W/O I-44 & AT MO EE - PAVEMENT RESURFACING & ADD TURN LNS AT MO EE	FRANKLIN	6788N-17	6P3246	N	N	2.94	\$3,138,000.00	\$2,431,000.00	\$3,608,395.45	\$3,164,442.21	(\$237,068.05)	(\$733,442.21)
MODOT	US 50	OVER THE BOURBEUSE RIVER - BRIDGE REHABILITATION	FRANKLIN	72290-23	SL0067	N	N	0.27	\$4,248,000.00	\$3,398,400.00	\$807,385.39	\$645,908.31	\$645,908.31	\$2,752,491.69
MODOT	US 50	WEST OF INDEPENDENCE RD TO MO 47 - RESURFACING,GUARDRAIL AND PED UPGRADES, AND PIPE REPLACEMENTS	FRANKLIN	6990Z-20	6P3436	N	N	2.42	\$7,065,000.00	\$5,652,000.00	\$8,585,623.65	\$6,825,054.94	\$796,921.54	(\$1,173,054.94)
MODOT	US 50	WEST OF MO AT TO I-44 - INTERSECTION IMPROVEMENTS (BRIDGE A6361)	FRANKLIN	5307A-11	6P2350	N	N	0.60	\$7,806,000.00	\$6,274,800.00	\$2,040,120.33	\$1,632,096.27	\$407,103.95	\$4,642,703.73
MODOT	US 61	AT MO W, NORTH POINT PRARIE RD, MCHUGH RD, & TIMBER TRACE DR - INTERSECTION SAFETY UPGRADES.	ST. CHARLES	7227U-23	SL0019	N	N	3.66	\$1,824,000.00	\$1,641,600.00	\$412,556.54	\$371,300.89	\$371,300.89	\$1,270,299.11
MODOT	US 61	I-64 TO BARRACKSVIEW RD - PAVEMENT MARKING	ST. LOUIS	6992C-20	6S3513	N	N	11.80	\$631,000.00	\$504,800.00	\$133,062.50	\$106,449.96	(\$12,156.59)	\$398,350.04
MODOT	US 61	LINCOLN COUNTY TO I-64 (PHASE I) - SAFETY AND OPERATION IMPROVEMENTS	ST. CHARLES	7229Z-23	SL0083	N	N	6.04	\$46,131,000.00	\$36,904,800.00	\$3,500,000.00	\$2,800,000.00	\$2,800,000.00	\$34,104,800.00
MODOT	US 61	N/O BIG BEND BLVD TO BARRACKSVIEW RD - PAVEMENT RESURFACING, SIGNAL RECONSTRUCTION, & ADA TRANSITION PLAN	ST. LOUIS	6807W-18	6S3281	N	Y	7.25	\$15,618,000.00	\$12,494,400.00	\$23,410,187.39	\$20,201,232.66	\$3,640,396.69	(\$7,706,832.66)
MODOT	US 67	0.8 MI S/O MISSOURI RIVER TO ARROWPOINT DR - ADD GUARD CABLE	ST. LOUIS	72170-22	6P3637	N	N	1.36	\$225,000.00	\$202,500.00	\$281,192.87	\$275,666.08	(\$5,455.75)	(\$73,166.08)
MODOT	US 67	AT DORSETT/MIDLAND - BRIDGE REPLACEMENT (BRIDGE A3509)	ST. LOUIS	6651D-16	6S3134	N	N	0.13	\$6,612,000.00	\$5,289,600.00	\$6,275,623.77	\$4,794,419.28	(\$38,954.54)	\$495,180.72
MODOT	US 67	BETWEEN MO 94 AND MISSOURI RIVER - ADD J TURNS	ST. CHARLES	7217N-22	6P3636	N	N	1.27	\$2,146,000	\$1,931,400	\$200,000	\$180,000	\$180,000.00	\$1,751,400.00
MODOT	US 67	BRIDGE REHABILITATION - OVER COLDWATER CREEK AND LYNN HAVEN LANE	ST. LOUIS	7220Z-22	6S3669	N	N	0.16	\$8,430,000.00	\$6,744,000.00	\$702,912.17	\$562,329.73	\$562,329.73	\$6,181,670.27
MODOT	US 67	I-270 TO MISSOURI BOTTOM RD - PAVEMENT RESURFACING AND SIGNAL UPGRADES	ST. LOUIS	7228E-23	SL0029	N	N	1.73	\$4,151,000.00	\$3,320,800.00	\$762,329.59	\$609,863.67	\$609,863.67	\$2,710,936.33
MODOT	US 67	I-70 TO 0.3 MI S/O MO D - RESURFACING & SIGN TRUSS REPLACEMENT	ST. LOUIS	6992K-20	6P3523	N	N	3.74	\$693,000.00	\$554,400.00	\$807,198.34	\$662,611.48	(\$14,045.08)	(\$108,211.48)
MODOT	US 67	I-70 TO MO D - PAVEMENT RESURFACING & UPGRADE PEDESTRIAN FACILITIES	ST. LOUIS	7219J-22	6S3557	N	Υ	3.44	\$9,193,000.00	\$7,354,400.00	\$800,000.00	\$640,000.00	\$640,000.00	\$6,714,400.00
MODOT	US 67	MO 367 TO MO AC - RESURFACING, REPL SIGNAL, UPGRADE GUARDRAIL & PED FACILITIES	ST. LOUIS	7217L-22	6P3623	N	Y	3.93	\$6,558,000.00	\$5,246,400.00	\$1,018,066.66	\$814,453.32	\$814,453.32	\$4,431,946.68

		Project Information							As Progran	nmed in TIP	Actual Bud	get to Date	Obligated	Federal Funds
Sponsor	Title	Description	County	TIP#	Sponsor #	Bike Elements	Ped Elements	Length (Miles)	Total Project Cost	Total Federal Cost	Total Project Cost	Total Federal Cost	Federal Funds Obligated in FY 2023 (10/1/22-9/30/23)	Remaining
MODOT	US 67	MO AC TO CANDLE LIGHT LANE - PAVEMENT RESURFACING & ADA UPGRADES	ST. LOUIS	7220A-22	6S3625	N	Y	3.70	\$7,729,000.00	\$6,143,200.00	\$1,329,639.92	\$1,063,711.93	\$1,063,711.93	\$5,079,488.07
MODOT	US 67	MO D TO SWAN AVE - RESURFACING, BRIDGE REPLACEMENT, & ADA TRANSITION PLAN IMPR.	ST. LOUIS	6798N-18	6S3280	N	Y	7.04	\$12,124,000.00	\$9,699,200.00	\$19,085,615.22	\$16,142,799.74	\$15,366,799.74	(\$6,443,599.74)
MODOT	US 67	OVER MO 180 - BRIDGE REHABILITATION	ST. LOUIS	7219Z-22	6S3621	N	N	0.06	\$2,539,000.00	\$2,031,200.00	\$305,000.00	\$244,000.00	\$244,000.00	\$1,787,200.00
MODOT	VARIOUS	SCOPING FOR FUTURE PROJECTS ON VARIOUS ROUTES - IN ST LOUIS DISTRICT	REGIONAL-M	6798G-18	6P3269	N	N	0.00	\$275,000.00	\$220,000.00	\$192,721.09	\$154,176.87	(\$25,823.13)	\$65,823.13
MODOT	VARIOUS BRIDGES	AT VARIOUS LOCATIONS ON INTERSTATES IN STL DISTRICT - BRIDGE DECK SEALING	ST. LOUIS	7217T-21	6P3646	N	N	0.60	\$569,000.00	\$512,100.00	\$509,594.79	\$484,115.10	(\$15,515.07)	\$27,984.90
MODOT	VARIOUS CULVERT REHABS	US 67 OVER COLDWATER CREEK, MO N OVER BALL CREEK - MO AC OVER MALINE CREEK (N/O CHAMBERS)	ST. LOUIS	6992X-21	6I3573	N	N	0.60	\$1,254,000.00	\$1,003,200.00	\$2,176,887.46	\$1,497,978.74	\$1,362,978.74	(\$494,778.74)
O'FALLON	MAIN ST, PHASE 1	PITMAN ST TO S/O RAILROAD TRACKS - RESURFACING - CURB RAMPS - SIDEWALKS	ST. CHARLES	6904-20	STP-7302(675)	N	Υ	0.32	\$2,374,599.00	\$1,899,679.00	\$2,565,627.98	\$1,899,679.00	\$1,759,680.21	\$0.00
O'FALLON	MAIN STREET, PHASE 2	PITMAN ST TO TERRA RD - RESURFACING - SHARED USE PATH (8') - UPGRADE SIDEWALK (5')	ST. CHARLES	7118-22	STP-7302(685)	Υ	Y	0.25	\$1,779,242.00	\$1,423,393.00	\$269,968.93	\$215,975.15	\$120,000.00	\$1,207,417.85
O'FALLON	MAIN STREET, PHASE 3	ST. JOSEPH AVE TO RR TRACKS (S/O CIVIC DR) - RESURFACING - UPGRADE SIDEWALKS - TWTL	ST. CHARLES	7192-23	STP-7302(690)	N	Υ	0.40	\$2,997,825.00	\$2,100,260.00	\$198,718.20	\$137,600.00	\$137,600.00	\$1,962,660.00
O'FALLON	MO N	AT MO K - ADD DUAL LEFT TURN LANES	ST. CHARLES	7242B-24	CMAQ-9901(692)	N	N	0.10	\$2,081,822.00	\$904,761.00	\$92,800.31	\$74,240.24	\$74,240.24	\$830,520.76
O'FALLON	WELDON SPRING ROAD, PHASE 1	TECHNOLOGY DR TO VALLEYBROOK DR - ROUNDABOUT-TWO WAY TURN LN - RECONSTRUCT (LOCAL FUNDS)	ST. CHARLES	7209-22	CMAQ-7302(691)	N	Y	0.30	\$2,658,405.00	\$1,041,764.00	\$285,873.73	\$121,324.00	\$30,000.00	\$920,440.00
OLIVETTE	CENTENNIAL GREENWAY, PHASE 1	WARSON PARK TO DIELMAN RD - SHARED USE PATH (10-12')	ST. LOUIS	7162-22	TAP-5627(606)	Υ	Y	1.01	\$5,125,000.00	\$1,000,000.00	\$3,467,607.96	\$884,335.50	\$884,335.50	\$115,664.50
PACIFIC	DENTON ROAD BRIDGE	OVER BRUSH CREEK - REPLACE BRIDGE - SIDEWALK (6')	FRANKLIN	6914-20	STP-5419(612)	N	Υ	0.20	\$1,391,494.00	\$1,113,195.00	\$1,688,842.46	\$1,113,195.00	\$8,207.34	\$0.00
PACIFIC	FOURTH STREET	W. OSAGE ST TO DENTON RD - RESURFACING - CURB-GUTTER - UPGRADE SIDEWALKS (5')	FRANKLIN	7243-23	STP-5419(616)	N	Y	0.55	\$1,123,902.00	\$899,120.00	\$95,307.72	\$76,246.17	\$76,246.17	\$822,873.83
PACIFIC	OSAGE ST	AT FIRST STREET - ADD RIGHT TURN LANE - INTERSECTION IMPROVEMENTS	FRANKLIN	7210-22	CMAQ-5419(615)	N	N	0.10	\$1,115,216.00	\$892,173.00	\$286,900.24	\$208,480.00	\$120,000.00	\$683,693.00
PACIFIC	WEST OSAGE STREET (BL 44)	NOONAN PLAZA TO I-44 OFF RAMP; WESTERN AVE TO VIADUCT ST - SIDEWALK (5')	FRANKLIN	7163-22	TAP-5419(614)	N	Y	0.38	\$340,411.00	\$215,706.00	\$329,894.20	\$215,706.00	\$215,706.00	\$0.00
RICHMOND HEIGHTS	MCKNIGHT ROAD SIDEWALK	CLAYTON RD TO GODWIN LN - SIDEWALK (6') - ONE SIDE	ST. LOUIS	6872-18	TAP-5412(605)	N	Y	0.70	\$898,600.00	\$718,880.00	\$747,997.31	\$598,397.85	(\$8,097.12)	\$120,482.15
SHREWSBURY	WEIL/WILHUSEN/ST. VINCENT	WEIL: SHREWSBURY-WILHUSEN; WILHUSEN: WEIL- LAC. STN - ST. VINCENT: WEIL-MURDOCH CUT-OFF - RESURFACING	ST. LOUIS	7124H-22	STP-4901(646)	N	Y	0.70	\$495,332.00	\$396,265.00	\$524,962.01	\$396,265.00	\$349,065.00	\$0.00
ST. CHARLES	2ND ST GREAT STREETS	CLARK ST TO BAYARD ST - UPGRADE SIDEWALKS (10') - PERVIOUS PAVERS	ST. CHARLES	7244A-23	TAP-7303(622)	N	Y	0.42	\$6,000,000	\$4,800,000	\$885,607	\$708,486	\$708,485.52	\$4,091,514.48
ST. CHARLES	DUCHESNE DRIVE	DROSTE RD TO W. CLAY ST - RECONSTRUCTION - LIGHTING - UPGRADE SIDEWALKS	ST. CHARLES	7193A-23	STP-5414(643)	N	Y	0.40	\$4,300,000.00	\$3,360,000.00	\$449,647.75	\$359,718.20	\$359,718.20	\$3,000,281.80
ST. CHARLES	MUEGGE ROAD	MEXICO RD TO OLD MUEGGE RD - SLAB REPLACEMENT - DIAMOND GRIND - SHARED USE PATH (10')	ST. CHARLES	7193B-23	STP-7302(692)	Y	Y	0.60	\$2,500,000.00	\$2,000,000.00	\$259,200.00	\$207,360.00	\$207,360.00	\$1,792,640.00
ST. CHARLES	S. FIFTH STREET	FAIRGROUNDS RD TO SAN JUAN DR - RECONSTRUCTION - SIDEWALK (5') - SHARED USE PATH (10')	ST. CHARLES	6960-23	STP-5414(636)	Y	Y	0.45	\$3,000,000.00	\$1,500,000.00	\$0.00	\$0.00	\$0.00	\$1,500,000.00
ST. CHARLES	SCAT TRANSIT PARKING UNDER I-70	UNDER I-70 AT S. MAIN STREET - BUS STOP-BIKE PATH - CONSTRUCT PARKING LOT (25 SPOTS FOR TRANSIT PARK & RIDE)	ST. CHARLES	7135-23	CMAQ-7306(601)	N	N	0.00	\$2,300,000.00	\$424,000.00	\$1,775,322.25	\$424,000.00	\$424,000.00	\$0.00

		Project Information							As Progran	nmed in TIP	Actual Bud	get to Date	Obligated	Federal Funds
Sponsor	Title	Description	County	TIP#	Sponsor #	Bike Elements	Ped Elements	Length (Miles)	Total Project Cost	Total Federal Cost	Total Project Cost	Total Federal Cost	Federal Funds Obligated in FY 2023 (10/1/22-9/30/23)	Remaining
ST. CHARLES	SECOND STREET	FIRST CAPITOL DR TO BOONES LICK RD - RECONSTRUCTION - UPGRADE SIDEWALKS (5')	ST. CHARLES	7120-22	STP-5414(640)	N	Y	0.43	\$2,600,000.00	\$2,080,000.00	\$492,822.25	\$360,000.00	\$80,000.00	\$1,720,000.00
ST. CHARLES	SIBLEY STREET/LINDENWOOD AVENUE SIDEWALK	SIBLEY: DUCHESNE - LINDENWOOD; LINDENWOOD: ALLEY- ELM - SIDEWALK (5-6')	ST. CHARLES	7164-22	TAP-7303(621)	N	Y	0.50	\$800,000.00	\$640,000.00	\$129,730.00	\$103,784.00	\$24,000.00	\$536,216.00
ST. CHARLES	ZUMBEHL RD	AT IPSWITCH LN - TRAFFIC SIGNAL - TURN LANES	ST. CHARLES	7136-23	CMAQ-7302(687)	N	N	0.10	\$500,000.00	\$250,000.00	\$537,526.45	\$250,000.00	\$250,000.00	\$0.00
ST. CHARLES COUNTY	GATEWAY GREEN LIGHT, PHASE 3	VARIOUS ROADS IN ST. CHARLES COUNTY - FIBEROPTIC CABLE, CCTV, DMS INSTALLATION, VEHICLE DETECTION	ST. CHARLES	6473-15	CMAQ-5414(623)	N	N	111.35	\$2,039,933.00	\$1,608,776.00	\$1,951,066.28	\$1,560,853.02	(\$4,517.40)	\$47,922.98
ST. CHARLES COUNTY	GATEWAY GREEN LIGHT, PHASE 6	VARIOUS RDS IN ST. CHARLES CO - PTZ CAMERAS, TRAVEL - TIME DETECTORS, FIBER, ATMS - SIGNAL OPT EMER. VEH. PREMPT	ST. CHARLES	6841A-19	CMAQ-5414(634)	N	N	10.00	\$2,553,398.00	\$1,995,171.00	\$3,330,027.31	\$1,955,171.00	\$750,074.07	\$40,000.00
ST. CHARLES COUNTY	GGL - BRYAN RD & WENTZVILLE PKWSIGNAL PERF. MODULE	BRYAN: W. TERRA LN TO MO N; WP VETERANS MEM PKWY TO US 61 - AUTOMATED TRAFFIC SIGNAL PERF SIGNAL OPTIMIZATION	ST. CHARLES	7137B-21	CMAQ-7302(688)	N	N	5.65	\$2,526,750.00	\$2,021,400.00	\$2,023,701.60	\$1,618,961.28	\$1,358,973.22	\$402,438.72
ST. CHARLES COUNTY	GGL - MID RIVERS MALL DR SIGNAL PERFORMANCE MODULE	I-70 NORTH OUTER RD TO S ST. PETERS PKWY - AUTOMATED TRAFFIC SIGNAL PERF SIGNAL OPTIMIZATION	ST. CHARLES	7137A-21	CMAQ-7305(621)	N	N	4.80	\$1,958,000.00	\$1,566,400.00	\$1,640,275.00	\$1,312,220.00	\$1,104,296.80	\$254,180.00
ST. CHARLES COUNTY	GGL - MUEGGE RD SIGNAL PERFORMANCE MODULE	CAVE SPRINGS RD TO OLD 94 - AUTOMATED TRAFFIC SIGNAL PERF SIGNAL OPTIMIZATION	ST. CHARLES	7211B-22	CMAQ-7302(695)	N	N	2.60	\$1,100,254.00	\$880,203.00	\$838,846.19	\$671,076.95	\$576,293.02	\$209,126.05
ST. CHARLES COUNTY	GUTERMUTH ROAD, PHASE 3	OLD GUTERMUTH RD TO MOTHERHEAD RD - RECONSTRUCTION - SIDEWALKS (5') TWTL (LOCALLY FUNDED)	ST. CHARLES	6923-22	STP-7302(678)	N	Y	0.62	\$3,400,000.00	\$1,020,000.00	\$5,307,817.29	\$1,020,000.00	\$1,020,000.00	\$0.00
ST. CHARLES COUNTY	INTERSTATE DRIVE	PROSPECT RD TO E/O QUAIL RIDGE PARK ENT RECONSTRUCTION - SHOULDER (6') - SIDEWALK (5')	ST. CHARLES	6961-22	STP-5414(638)	N	Y	1.00	\$1,539,500.00	\$900,000.00	\$2,840,878.25	\$900,000.00	\$900,000.00	\$0.00
ST. CHARLES COUNTY	JUNGERMANN/SALT LICK/SPENCER ATSPM	JUNGERMANN: MO 364 TO BOONE H; SALT LICK I- 70 TO SPAN TRL - SPENCER: PREMIER PKWY TO WILLOTT RD	ST. CHARLES	7258A-23	CMAQ-9901(675)	N	N	7.00	\$2,370,326.00	\$1,896,261.00	\$179,186.00	\$143,348.00	\$143,348.00	\$1,752,913.00
ST. CHARLES COUNTY	MAIN STREET (O'FALLON) ATSPM	MO P TO PITMAN ST - SIGNAL OPTIMIZATION	ST. CHARLES	7258B-23	CMAQ-9901(676)	N	N	1.70	\$554,926.00	\$443,941.00	\$88,000.00	\$70,400.00	\$70,400.00	\$373,541.00
ST. CHARLES COUNTY	MO 364	W/O HERITAGE CROSSING - NEW WB ON/ OFF RAMP	ST. CHARLES	6932-19	CMAQ-7302(679)	N	N	0.20	\$2,808,000.00	\$1,404,000.00	\$1,469,477.83	\$734,738.92	(\$24,609.97)	\$669,261.08
ST. CHARLES COUNTY	MO N	AT HOPEWELL RD - REALIGN INTERSECTION	ST. CHARLES	6606-18	STP-5664(605)	N	N	0.44	\$1,795,000.00	\$1,096,000.00	\$1,746,517.43	\$1,095,999.99	(\$0.01)	\$0.01
ST. CHARLES COUNTY	WESTWOOD DRIVE	MO 94 TO SOUTH BREEZE LANE - RECONSTRUCTION	ST. CHARLES	6500-17	STP-5414(629)	N	Y	1.21	\$3,215,000.00	\$805,500.00	\$3,382,548.86	\$805,499.99	(\$0.01)	\$0.01
ST. CHARLES COUNTY	ZUMBEHL/ELM/FIFTH/KINGSHW Y ATSPM	ZUM - I-70-HAWKS NEST; ELM: MUELLER-ELM PT - KINGSHWY: CLAY-ELM; FIFTH: BOONES-JEFF	ST. CHARLES	7258C-23	CMAQ-9901(677)	N	N	4.25	\$2,004,203.00	\$1,603,363.00	\$150,950.00	\$120,760.00	\$120,760.00	\$1,482,603.00
ST. LOUIS	COMPTON AVENUE BRIDGE	OVER MILL CREEK RAILYARD - REPLACE BRIDGE - CYCLETRACK - SIDEWALK (6')	ST. LOUIS CITY	6828-19 & 6828A-23	STP-5451(602)	Υ	Y	0.41	\$22,500,000.00	\$19,433,816.00	\$22,498,902.00	\$19,432,937.20	\$17,474,338.00	\$878.80
ST. LOUIS	HAMILTON AVE BRIDGE	OVER METROLINK - BRIDGE REPLACEMENT	ST. LOUIS CITY	5205E-19	BRO-B115(018)	N	N	0.10	\$2,422,714.00	\$1,938,171.00	\$3,039,916.36	\$2,916,469.67	\$2,589,464.09	(\$978,298.67)
ST. LOUIS	JEFFERSON AVE/PARNELL ST, PHASE 2	CASS ST TO NATURAL BRIDGE - RESURFACING - SIDEWALKS IMPR LN REDUCT. 6 TO 4 - 20TH STREET - MARKET ST TO ST. LOUIS AVE - CYCLETRACK - TRAF. SIGNALS - SHARED USE PATH - LIGHTING - SIDEWALK - SIGNAL INTERCNT	ST. LOUIS CITY	6849-18 & 6849A-23 & 6849B-22 & 6982A-20	STP-5617(602)	N	Y	0.90	\$35,495,000.00	\$22,651,000.00	\$35,314,132.00	\$22,651,000.00	\$5,000,000.00	\$0.00
ST. LOUIS	TRAFFIC MANAGEMENT ENHANCEMENTS, PHASE 5	DELMAR: DEBALIVIERE TO VANDEVENTER - FIBER - SIDEWALK - PTZ CAMERAS - INTERCONNECTION	ST. LOUIS CITY	7246B-23	CMAQ-9901(690)	N	Y	2.70	\$4,400,000	\$3,520,000	\$426,300	\$341,040	\$341,040.00	\$3,178,960.00

		Project Information							As Progran	nmed in TIP	Actual Bud	get to Date	Obligated	Federal Funds
Sponsor	Title	Description	County	TIP#	Sponsor #	Bike Elements	Ped Elements	Length (Miles)	Total Project Cost	Total Federal Cost	Total Project Cost	Total Federal Cost	Federal Funds Obligated in FY 2023 (10/1/22-9/30/23)	Remaining
ST. LOUIS CITY	2022 NON STATE BRIDGE INSPECTIONS	N/A	ST. LOUIS	N/A	N/A	N	N	0.00	N/A	N/A	\$36,833.45	\$29,466.76	\$5,466.76	N/A
ST. LOUIS CITY	2024 NON STATE BRIDGE INSPECTIONS	N/A	ST. LOUIS	N/A	N/A	N	N	0.00	N/A	N/A	\$40,000.00	\$32,000.00	\$32,000	N/A
ST. LOUIS CITY	OFF-SYSTEM BRIDGE MAINTENANCE	MAINTENANCE AND REPAIR OF 8 BRIDGES - CONCEPTUAL STUDY FOR BRIDGE MAINTENANCE	ST. LOUIS	5205B-13	BRO-B115(15)	N	N	0.10	\$1,071,000.00	\$865,020.00	\$3,419,510.50	\$2,912,076.71	(\$4.50)	(\$2,047,056.71)
ST. LOUIS COUNTY	AIRPORT RD	E/O I-170 TO N FLORISSANT RD - RESURFACING - CURB RAMPS	ST. LOUIS	6745J-21	STP-5595(617)	N	Y	1.80	\$3,700,100.00	\$2,220,060.00	\$8,413,836.87	\$2,220,060.00	\$2,105,460.00	\$0.00
ST. LOUIS COUNTY	BIG BEND BLVD - 2026	ELM AVE TO I-44 - RESURFACING - SIDEWALK UPGRADES - LN REDUCTION (4 TO 2)	ST. LOUIS	7247A-24	STP-9901(679)	N	Y	0.45	\$1,965,700.00	\$1,572,560.00	\$279,500.00	\$223,600.00	\$223,600.00	\$1,348,960.00
ST. LOUIS COUNTY	CHESTERFIELD PKWY WEST (SOUTH) - 2022	I-64 TO CLARKSON RD - RESURFACING - CURB RAMPS	ST. LOUIS	6905D-22	STP-5410(632)	N	Y	0.90	\$2,768,400.00	\$1,100,000.00	\$4,519,115.07	\$1,100,000.00	\$1,100,000.00	\$0.00
ST. LOUIS COUNTY	CREVE COEUR MILL ROAD - 2021	PRICHARD FARM RD TO APPROX 350' W/O MCKELVEY RD RESURFACING - SLAB REPLACEMENT - FIBEROPTIC	ST. LOUIS	6834D-21	STP-5526(646)	N	Y	1.27	\$2,351,100.00	\$1,100,000.00	\$2,587,814.84	\$1,100,000.00	\$1,100,000.00	\$0.00
ST. LOUIS COUNTY	DORSETT ROAD - 2026	MARINE AVE TO CALAMAIDE - RESURFACING/UPRG. SIDEWALK - SHARED USE PATH (10') PARKLAND WOODS TO MCKELVEY	ST. LOUIS	7247B-24	STP-9901(680)	Y	Y	1.20	\$5,369,000.00	\$2,684,500.00	\$571,143.14	\$289,500.00	\$289,500.00	\$2,395,000.00
ST. LOUIS COUNTY	HANLEY ROAD - 2021	CANTON RD TO MO D (PAGE AVE) - RESURFACING	ST. LOUIS	6834E-21	STP-5407(617)	N	Υ	0.44	\$2,001,000.00	\$1,100,000.00	\$2,072,627.38	\$1,100,000.00	\$1,100,000.00	\$0.00
ST. LOUIS COUNTY	HANLEY ROAD - 2026	DALE AVE TO W BRUNO AVE - RESURFACING - SIDEWALK UPGRADES	ST. LOUIS	7247C-24	STP-5613(611)	N	Υ	0.40	\$2,429,900.00	\$1,943,920.00	\$221,971.62	\$177,577.29	\$177,577.29	\$1,766,342.71
ST. LOUIS COUNTY	HAWKINS/NEW SUGAR CREEK RD - 2026	NEWPORT LANDING TO JEFFERSON CO LINE - RESURFACING - SHARED USE PATH (10') - ROCKWOOD SCHOOL TO JEFF CO LINE	ST. LOUIS	7247D-24	STP-9901(681)	Υ	Y	0.70	\$3,352,580.00	\$2,346,806.00	\$389,688.74	\$274,596.00	\$274,596.00	\$2,072,210.00
ST. LOUIS COUNTY	HOWDERSHELL ROAD - 2026	I-270 TO 100' N/O UTZ LN - RESURFACING - UPGRADE SIDEWALKS - SIGNAL IMPR.	ST. LOUIS	7247E-24	STP-9901(682)	N	Y	0.80	\$5,419,611.00	\$3,522,747.00	\$470,686.11	\$376,548.88	\$376,548.88	\$3,146,198.12
ST. LOUIS COUNTY	HUDSON DR BRIDGE	OVER BLACK JACK CREEK - BRIDGE REHABILITATION	ST. LOUIS	5204D-19	BRO-B096(004)	N	N	0.10	\$658,100.00	\$526,480.00	\$1,811,472.99	\$1,487,263.74	\$1,318,970.32	(\$960,783.74)
ST. LOUIS COUNTY	J.S. MCDONNELL BLVD BRIDGE	OVER COLDWATER CREEK - REPLACE BRIDGE - SHOULDER (5'/3')	ST. LOUIS	6905C-20	STP-4900(640)	N	N	0.10	\$2,552,300.00	\$1,900,000.00	\$4,601,839.50	\$1,900,000.01	\$1,678,235.01	(\$0.01)
ST. LOUIS COUNTY	JENNINGS STN/CHAIN OF ROCKS RD - 2026	HALLS FERRY RD TO ST. LOUIS CITY LIMIT - RESURFACING - SHAREED USE PATH (10') - SIDEWALK UPGRDE	ST. LOUIS	7247F-24	STP-9901(683)	Y	Y	1.20	\$4,763,250.00	\$3,334,275.00	\$675,843.71	\$518,595.00	\$518,595.00	\$2,815,680.00
ST. LOUIS COUNTY	KINGSLAND AVENUE - 2022	VERNON TO DELMAR BLVD - RESURFACING - CURB RAMPS	ST. LOUIS	6905E-20	STP-5526(648)	N	Υ	0.40	\$1,189,848.00	\$800,000.00	\$1,509,620.10	\$800,000.00	\$800,000.00	\$0.00
ST. LOUIS COUNTY	LARIMORE ROAD SIDEWALK	GERONA CT TO MADRID/TRAMPE AVE - SIDEWALK (5')	ST. LOUIS	7166-24	TAP-5509(602)	N	Υ	0.47	\$429,960.00	\$313,820.00	\$469,995.80	\$313,820.00	\$313,820.00	\$0.00
ST. LOUIS COUNTY	LUCAS-HUNT ROAD (NORTH) - 2020	HORD AVENUE/HUISKAMP AVE TO HALLS FERRY (MO AC) - RESURFACING - BIKE LN (5')	ST. LOUIS	6745E-19	STP-9901(637)	Y	N	1.50	\$2,380,000.00	\$1,744,000.00	\$2,070,584.47	\$1,656,467.58	(\$87,532.42)	\$87,532.42
ST. LOUIS COUNTY	MASON ROAD - 2022	CLAYTON RD TO 100' N/O MASON RIDGE RD - RESURFACING - SHARED USE PATH (8') - CURB RAMPS	ST. LOUIS	6905A-20	STP-5574(606)	Y	Y	0.60	\$1,869,960.00	\$1,472,920.00	\$1,939,622.18	\$1,472,920.00	\$1,318,320.00	\$0.00
ST. LOUIS COUNTY	MIDLAND BLVD (EAST) - 2022	WOODSON RD TO NORTH & SOUTH RD - RESURFACING - CURB RAMPS	ST. LOUIS	6905F-22	STP-5523(623)	N	Y	1.45	\$3,775,300.00	\$1,600,000.00	\$4,511,080.00	\$1,600,000.00	\$1,600,000.00	\$0.00
ST. LOUIS COUNTY	MILBURN ROAD	AT YAEGER RD - ROUNDABOUT - SIDEWALKS	ST. LOUIS	7247J-23	CMAQ-9901(684)	N	Y	0.10	\$2,295,700.00	\$1,606,990.00	\$328,513.06	\$169,260.00	\$169,260.00	\$1,437,730.00
ST. LOUIS COUNTY	N. ELIZABETH AVENUE- 2022	PERSHALL RD TO CHAMBERS RD - RESURFACING - CURB RAMPS	ST. LOUIS	6905G-22	STP-5513(610)	N	Y	1.65	\$1,374,000.00	\$800,000.00	\$1,700,000.00	\$800,000.01	\$800,000.01	(\$0.01)
ST. LOUIS COUNTY	NEW BALLWIN ROAD - 2022	TWIGWOOD DR TO OAK LEAF MANOR CT - RESURFACING - CURB RAMPS	ST. LOUIS	6905H-22	STP-5494(602)	N	Y	1.10	\$2,011,600.00	\$800,000.00	\$2,737,207.00	\$800,000.00	\$800,000.00	\$0.00
ST. LOUIS COUNTY	NEW HALLS FERRY ROAD SIDEWALK	LINDBERGH BLVD (US 67) TO COUGAR DR - SIDEWALKS (5')	ST. LOUIS	7247G-24	TAP-9901(685)	N	Υ	0.20	\$732,600.00	\$586,080.00	\$95,018.07	\$62,000.00	\$62,000.00	\$524,080.00

		Project Information							As Progran	nmed in TIP	Actual Bud	get to Date	Obligated	Federal Funds
Sponsor	Title	Description	County	TIP#	Sponsor #	Bike Elements	Ped Elements	Length (Miles)	Total Project Cost	Total Federal Cost	Total Project Cost	Total Federal Cost	Federal Funds Obligated in FY 2023 (10/1/22-9/30/23)	Remaining
ST. LOUIS COUNTY	NORTH HANLEY ROAD - 2019	ST. CHARLES ROCK RD (MO 180) TO NATURAL BRIDGE RD (MO 115) - RESURFACING - CURB RAMPS	ST. LOUIS	6607G-17	STP-5613(607)	N	Y	1.04	\$2,530,700.00	\$1,854,160.00	\$3,769,188.88	\$1,854,160.00	\$59,128.01	\$0.00
ST. LOUIS COUNTY	PENNSYLVANIA AVENUE, PHASE 1 - 2026	PAGE AVE (MO D) TO ST. CHARLES ROCK RD (MO 180) - RESURFACING - LN REDUCTION (4 TO 2) - UPGRADE SIDEWALKS	ST. LOUIS	7247H-24	STP-9901(686)	N	Y	0.88	\$2,147,410.00	\$1,503,187.00	\$264,600.00	\$209,937.00	\$209,937.00	\$1,293,250.00
ST. LOUIS COUNTY	S. WOODS MILL	AT CONWAY - INTERSECTION IMPROVEMENTS - TURN LNS - TRAFFIC SIGNAL	ST. LOUIS	7139-21	CMAQ-5529(616)	N	N	0.10	\$755,000.00	\$604,000.00	\$1,059,378.16	\$604,000.00	\$539,165.65	\$0.00
ST. LOUIS COUNTY	S. WOODS MILL ROAD - 2026	I-64 TO BROOKING PARK DR - RESURFACING - SIDEWALK (5') - BUFFERED BIKE LANES	ST. LOUIS	7247I-24	STP-9901(687)	N	N	0.60	\$1,625,600.00	\$1,300,480.00	\$110,534.87	\$88,427.89	\$88,427.89	\$1,212,052.11
ST. LOUIS COUNTY	ST. CHARLES ROCK ROAD (WEST) - 2019	TAUSSIG ROAD TO EARTH CITY EXPRESSWAY (MO 141) - RESURFACING	ST. LOUIS	6607B-17	STP-5522(614)	N	N	1.31	\$2,351,000.00	\$1,678,040.00	\$2,064,989.33	\$1,651,991.46	(\$26,048.54)	\$26,048.54
ST. LOUIS COUNTY	VORHOF DR BRIDGE	OVER BLACK JACK CREEK - BRIDGE REHABILITATION	ST. LOUIS	5204F-19	BRO-B096(006)	N	N	0.10	\$637,300.00	\$509,840.00	\$1,758,920.67	\$1,482,635.95	\$1,314,342.53	(\$972,795.95)
ST. LOUIS COUNTY	WASHINGTON STREET - 2021	RUE ST. PIERRE TO FATIMA CT - RESURFACING	ST. LOUIS	6834H-21	STP-5598(609)	N	Υ	1.42	\$1,795,000.00	\$1,100,000.00	\$4,337,832.50	\$1,100,000.00	\$1,100,000.00	\$0.00
ST. LOUIS COUNTY	WEIDMAN ROAD - 2022	TURTLE COVE DR TO MANCHESTER RD (MO 100) - RESURFACING - CURB RAMPS	ST. LOUIS	6905J-22	STP-5538(603)	N	Y	0.75	\$1,511,100.00	\$800,000.00	\$1,889,942.70	\$800,000.00	\$800,000.00	\$0.00
ST. LOUIS COUNTY	WYNCREST DR BRIDGE	OVER BRANCH OF GRAND GLAIZE CREEK - BRIDGE REPLACEMENT	ST. LOUIS	5204G-19	BRO-B096(007)	N	N	0.10	\$1,637,000.00	\$1,309,600.00	\$1,704,991.73	\$1,704,991.73	\$1,427,004.58	(\$395,391.73)
ST. LOUIS COUNTY	YAEGER ROAD - 2020	RINGER RD TO PATTERSON RD - RESURFACING	ST. LOUIS	6745I-19	STP-9901(639)	N	N	1.83	\$1,509,600.00	\$1,106,080.00	\$1,239,878.38	\$991,902.70	(\$2,450.71)	\$114,177.30
ST. PETERS	BARKWOOD TRAILS DRIVE	JUNGERMANN RD TO MAPLE TREE DR - RECONSTRUCTION - UPGRADE SIDEWALK (6')	ST. CHARLES	7197A-23	STP-7305(622)	N	Y	0.76	\$2,198,398.00	\$1,758,718.00	\$333,858.58	\$267,086.86	\$267,086.86	\$1,491,631.14
ST. PETERS	HARVESTER ROAD	AT QUEENSBROOKE BLVD - REPLACE SIGNAL - FIBER - SIDEWALK - QUEENSBROOKE TO SUGARWOOD	ST. CHARLES	7259-23	CMAQ-7305(625)	N	Y	0.10	\$688,813.00	\$551,051.00	\$116,278.00	\$93,022.00	\$93,022.00	\$458,029.00
ST. PETERS	JUNGS STATION ROAD	KINGS CROSSING TO COUNTRY MILL CT - SLAB REPLACEMENT - SIDEWALKS (5') - DIAMOND GRIND	ST. CHARLES	7197B-23	STP-7305(623)	N	Y	0.61	\$1,994,483.00	\$1,595,586.00	\$280,000.00	\$182,804.00	\$182,804.00	\$1,412,782.00
ST. PETERS	MEXICO ROAD BRIDGE	AT DARDENNE CREEK - BRIDGE REHABILITATION	ST. CHARLES	7197C-23	STP-4950(605)	N	N	0.10	\$558,795.00	\$447,036.00	\$143,281.86	\$52,265.00	\$52,265.00	\$394,771.00
ST. PETERS	MID RIVERS MALL DR	AT ST. PETERS-HOWELL RD - TURN LANES - UPGRADE TRAFFIC SIGNAL	ST. CHARLES	7212-22	CMAQ-5615(602)	N	N	0.10	\$555,510.00	\$444,408.00	\$124,200.00	\$80,216.00	\$32,000.00	\$364,192.00
ST. PETERS	SPENCER ROAD	THOELE RD/SPRINGWOOD DR TO WILLOT RD - RECONSTRUCTION - MINI ROUNDABOUTS - SIDEWALK (6')	ST. CHARLES	6965-23	STP-7305(620)	N	Y	0.74	\$1,509,176.00	\$1,207,340.00	\$2,718,870.38	\$1,207,340.00	\$1,207,340.00	\$0.00
SUNSET HILLS	ROTT ROAD/WEST WATSON ROAD, PHASE 2	ROBYN RD TO WEBER HILL RD - RESURFACING - SIDEWALK (5')	ST. LOUIS	7248-23	STP-5410(635)	N	Y	0.85	\$1,695,000.00	\$1,356,000.00	\$230,576.08	\$136,000.00	\$136,000.00	\$1,220,000.00

		Project Information							As Progran	nmed in TIP	Actual Bud	lget to Date	Obligated	Federal Funds
Sponsor	Title	Description	County	TIP#	Sponsor #	Bike Elements	Ped Elements	Length (Miles)	Total Project Cost	Total Federal Cost	Total Project Cost	Total Federal Cost	Federal Funds Obligated in FY 2023 (10/1/22-9/30/23)	Remaining
SUNSET HILLS	WEST WATSON ROAD	GRAVOIS RD (MO 30) TO WEBER HILL RD - RESURFACING - SHARED USE PATH (10') - SIDEWALK (5')	ST. LOUIS	6966-21	STP-5410(633)	Y	Y	1.25	\$1,286,200.00	\$1,028,960.00	\$1,680,268.27	\$1,028,960.00	\$828,960.00	\$0.00
UNION	N. OAK STREET	E. SPRINGFIELD AVE TO US 50 - RESURFACING - SIDEWALKS (6-10')	FRANKLIN	6968-22	STP-6200(614)	N	Y	0.10	\$452,276.00	\$309,249.00	\$383,709.50	\$306,967.60	\$306,967.60	\$2,281.40
UNIVERSITY CITY	CANTON AVENUE, PHASE 1	NORTH & SOUTH RD TO N. HANLEY RD - RESURFACING - SIDEWALKS (6')	ST. LOUIS	6969-21	STP-5402(618)	N	Υ	0.40	\$918,771.00	\$735,017.00	\$957,379.35	\$735,017.00	\$72,785.17	\$0.00
UNIVERSITY CITY	WESTGATE AVE	DELMAR BLVD TO MO 340 (OLIVE BLVD) - RESURFACING - UPGRADE SIDEWALK	ST. LOUIS	6838-19	STP-5402(616)	N	Y	0.46	\$1,915,342.00	\$932,274.00	\$1,339,668.66	\$932,274.00	\$811,283.03	\$0.00
VALLEY PARK	ST. LOUIS AVENUE, PHASE 1	SEVENTH STREET TO THE LEVEE CLOSURE STRUCTURE - RECONSTRUCTION - SIDEWALKS (5')	ST. LOUIS	6751-18	STP-9901(641)	N	Y	0.36	\$1,315,177.00	\$1,052,142.00	\$1,260,168.41	\$1,008,134.72	(\$44,007.28)	\$44,007.28
VALLEY PARK	ST. LOUIS AVENUE, PHASE 2	THIRD ST TO SEVENTH ST - RECONSTRUCTION - SIDEWALK (5')	ST. LOUIS	6839-19	STP-9901(648)	N	Y	0.42	\$1,640,430.00	\$1,312,344.00	\$1,767,071.66	\$1,312,343.90	(\$0.10)	\$0.10
VALLEY PARK	ST. LOUIS AVENUE/BECKETT/MARSHALL, PHASE 3	MO 141 TO 3RD ST - RECONSTRUCT: RR TO 3RD; RESURF: RR TO 141 - SIDEWALKS (5')	ST. LOUIS	6918-20	STP-9901(651)	N	Y	0.42	\$1,814,091.00	\$1,431,273.00	\$1,918,613.54	\$1,431,273.00	\$1,309,155.57	\$0.00
VINITA PARK	NORTH & SOUTH ROAD/MIDLAND SIDEWALKS, PHASE 2	N/S: PAGE TO MIDLAND; MIDLAND: N/S TO DELPORT - SIDEWALKS (5-6')	ST. LOUIS	6752A-21	STP-9901(655)	N	Y	0.98	\$1,060,000.00	\$848,000.00	\$198,193.15	\$158,554.52	\$80,000.00	\$689,445.48
WASHINGTON	BUSCH CREEK GREENWAY	SUNNYSIDE ST TO RIVERFRONT TRAIL - SHARED LANE PATH (10') - SHARED LN MARKINGS	FRANKLIN	6879-18	TAP-6406(606)	Y	Y	2.50	\$524,910.00	\$415,177.00	\$662,995.55	\$386,307.24	\$17,946.04	\$28,869.76
WASHINGTON	FRONT STREET, PHASE 2	STAFFORD ST TO JEFFERSON ST - RESURFACING - CURB/GUTTER - UPGRADE SIDEWALKS	FRANKLIN	7199A-23	STP-4940(607)	N	Y	0.51	\$1,057,000.00	\$845,600.00	\$129,700.00	\$72,000.00	\$72,000.00	\$773,600.00
WASHINGTON	HIGH STREET, PHASE 2	FIFTH ST TO FRONT ST - RESURFACING - CURB/GUTTER - UPGRADE SIDEWALK	FRANKLIN	7199B-23	STP-4940(608)	N	Y	0.70	\$1,193,750.00	\$955,000.00	\$142,578.49	\$72,000.00	\$72,000.00	\$883,000.00
Washington	JEFFERSON STREET	FIFTH ST TO MO 100 - RESURFACING - SIDEWALK (5') - CURB & GUTTER	FRANKLIN	6970-21	STP-6406(607)	N	Y	1.02	\$1,469,925.00	\$1,175,940.00	\$208,914.63	\$167,131.71	\$20,000.00	\$1,008,808.29
WASHINGTON	THIRD STREET	MO 47 TO JEFFERSON ST - RESURFACING - SIDEWALK (5')	FRANKLIN	6910-20	STP-6401(602)	N	Y	0.65	\$917,990.00	\$734,392.00	\$1,619,562.90	\$734,392.00	\$678,420.95	\$0.00
WASHINGTON	WESTLINK DRIVE	BLUFF RD TO W. MAIN ST OVERLAY - IMPROVE INTERSECTION AT BLUFF RD	FRANKLIN	6971-21	STP-6400(627)	N	N	1.02	\$547,750.00	\$438,200.00	\$484,882.35	\$387,905.88	\$328,298.68	\$50,294.12
WEBSTER GROVES	BIG BEND BOULEVARD SIDEWALK, PHASE 1	OAKWOOD AVE TO DALE AVE - SIDEWALK (6') NORTH SIDE - LIGHTING	ST. LOUIS	6840-20	STP-5537(623)	N	Y	0.20	\$343,726.00	\$247,730.00	\$218,876.36	\$175,101.09	(\$1,075.07)	\$72,628.91
WENTZVILLE	MEXICO ROAD	JOSEPHVILLE RD TO MIDLAND PARK DR - OVERLAY - SHOULDERS (3') - SIDEWALK (6') - WWPARK DR TO SCHOOL	ST. CHARLES	7200-23	STP-7304(618)	N	Y	2.15	\$4,500,000.00	\$1,800,000.00	\$481,151.52	\$183,230.00	\$183,230.00	\$1,616,770.00
WENTZVILLE	MO Z	AT INTERSTATE DR - ADD NB RIGHT TURN LANE	ST. CHARLES	6984-20	CMAQ-7304(611)	N	N	0.10	\$201,400.00	\$160,000.00	\$296,161.34	\$160,000.00	\$137,409.00	\$0.00
WENTZVILLE	MO Z	AT INTERSTATE DR - RESTRIPE MO Z INT. DR TO 70 (LOC. FUND) - UPGRADE TRAFFIC SIGNAL - INTERSECTION IMPROVEMENTS	ST. CHARLES	7140-21	CMAQ-7304(615)	N	N	0.10	\$2,400,000.00	\$1,200,000.00	\$2,185,969.09	\$1,200,000.00	\$1,016,690.45	\$0.00
WENTZVILLE	PEARCE BLVD	AT LINN AVE - TRAFFIC SIGNAL	ST. CHARLES	7260-23	CMAQ-7304(619)	N	N	0.10	\$865,000.00	\$432,500.00	\$97,037.00	\$48,263.00	\$48,263.00	\$384,237.00
WENTZVILLE	PEINE ROAD	60' E/O FOREST WAY DR TO 675' W/O STEWART SPRINGS DR - RESURFACING - SHOULDERS (3') - CURVE IMPR.	ST. CHARLES	6972-21	STP-7304(612)	N	Y	1.54	\$2,500,000.00	\$1,250,000.00	\$469,464.00	\$375,571.20	\$120,000.00	\$874,428.80
WENTZVILLE	W. PEARCE (I-70 N. OUTER RD)	MAY RD TO 200' W/O FAITH CHURCH ENT RESURFACING - SHOULDERS (2') - FENCING	ST. CHARLES	6973-21	STP-7304(613)	N	N	1.49	\$1,400,001.00	\$1,120,000.00	\$1,338,200.00	\$1,070,559.90	\$959,999.90	\$49,440.10
WENTZVILLE	WENTZVILLE PARKWAY	MEYER RD TO PARKWAY RIDGE BLVD - RECONSTRUCT - TWTL (LOCALLY FUNDED) - SHARED USE PATH (10')	ST. CHARLES	7127-23	STP-7304(616)	N	Y	0.41	\$2,300,000.00	\$1,150,000.00	\$65,044.00	\$32,522.00	\$32,522.00	\$1,117,478.00

		Project Information							As Progran	nmed in TIP	Actual Bud	get to Date	Obligated	Federal Funds
Sponsor	Title	Description	County	TIP#	Sponsor #	Bike Elements	Ped Elements	Length (Miles)	Total Project Cost	Total Federal Cost	Total Project Cost	Total Federal Cost	Federal Funds Obligated in FY 2023 (10/1/22-9/30/23)	Remaining
WENTZVILLE	WENTZVILLE PARKWAY SIDEWALK	W. PEARCE BLVD TO VETERANS MEMORIAL PKWY - SIDEWALK (6')	ST. CHARLES	7168-22	TAP-7304(617)	N	Y	0.25	\$620,000.00	\$496,000.00	\$77,495.44	\$61,996.35	\$2,400.00	\$434,003.65
WILDWOOD	MO 109	AT MO BA (SOUTH) - ROUNDABOUT - SHARED USE PATH (10')	ST. LOUIS	7129-22	STP-5602(625)	Υ	Y	0.20	\$1,700,000.00	\$1,360,000.00	\$235,000.00	\$188,000.00	\$40,000.00	\$1,172,000.00
WILDWOOD	OLD STATE ROAD SHARED USE PATH	OLD STATE PLACE DR TO NANTUCKET ISLAND DR - SHARED USE PATH (10') - CONNECTION TO WATERFRONT WAY	ST. LOUIS	7169-22	TAP-5500(688)	Y	Y	0.36	\$1,400,000.00	\$1,120,000.00	\$170,818.05	\$128,000.00	\$128,000.00	\$992,000.00

		Project Information							As Progran	nmed in TIP	Actual Bud	get to Date	Obligation	- Federal Funds
Sponsor	Title	Description	County	TIP#	Sponsor #	Bike Elements	Ped Elements	Length (Miles)	Total Project Cost	Total Federal Cost	Total Project Cost	Total Federal Cost	Federal Funds Obligated in FY 2023 (10/1/22-9/30/23)	Remaining
ALTON	ROCK SPRINGS RD/COLLEGE AVE SIDEWALK	ROCK SPRINGS: MEMORIAL DR TO BROWN ST - COLLEGE AT ROCK SPR - SIDEWALK (5')	MADISON	7170A-24	21-00231-03-SW	N	Y	0.29	\$727,500	\$469,315	\$589,625	\$469,315	\$469,315	\$0
ALTON	STATE STREET, PHASE 2	LOGAN ST TO 210' S/O ROZIER ST - RESURFACING - CURB RAMPS	MADISON	7141A-24	20-00238-01-RS	N	Y	0.53	\$897,000	\$580,000	\$743,000	\$580,000	\$580,000	\$0
AMERICA'S CENTRAL PORT DISTRICT	INDUSTRIAL DISTRICT ROADWAY IMPROVEMENTS	ACCESS INTO AND OUT OF PORT - RESURFACING	MADISON	6894A-19	18-00003-00-PV	N	N	1	\$2,000,340	\$1,590,340	\$3,291,630	\$2,633,304	\$2,633,304	(\$1,042,964)
BELLEVILLE	LEBANON AVENUE	F ST TO IL 161 EXCLUDING METROLINK OVERPASS - RESURFACING	ST. CLAIR	6832-21	17-00169-02-RS	N	Y	0.9	\$623,681	\$377,226	\$947,999	\$377,226	\$377,226	\$0
COLUMBIA	GM&O CONNECTOR SHARED USE PATH	CHERRY ST TO CENTERVILLE/MAIN ST - SHARED USE PATH (10')	MONROE	7170B-22	21-00057-00-BT	Υ	Y	0.38	\$394,900	\$276,430	\$345,900	\$242,130	\$242,130	\$34,300
EDWARDSVILLE	N BUCHANAN STREET	HILLSBORO AVE TO E UNION ST - RESURFACING - CURB & GUTTER	MADISON	6856-21 & 6856A-21	17-00110-00-RS	N	Y	0.31	\$975,000	\$410,250	\$900,000	\$410,250	\$410,250	\$0
EDWARDSVILLE	UNIVERSITY DRIVE, PHASE 1	IL 157 TO DEVON CT - RESURFACING - SIDEWALKS(5') - RECONSTRUCTION	MADISON	6985G-23	19-00113-00-PV	N	Y	0.21	\$617,859	\$337,769	\$721,226	\$25,571	\$25,571	\$312,198
EWGCOG	FY22 EAST WEST GATEWAY MPO 3-C PL/FTA FUNDS - FUNCTION P11	PLANNING FUNDS	N/A	N/A	N/A	N	N	N/A	N/A	N/A	\$897,203	\$257,763	\$257,763	N/A
EWGCOG	FY24 EAST WEST GATEWAY MPO 3-C PL/FTA FUNDS - FUNCTION P11	PLANNING FUNDS	N/A	N/A	N/A	N	N	N/A	N/A	N/A	\$1,904,712	\$1,523,770	\$1,523,770	N/A
EWGCOG	P11 EAST-WEST GATEWAY COUNCIL OF GOVERNMENTS ST. LOUIS-ALTON FY 23 3 - C	PLANNING FUNDS	N/A	N/A	N/A	N	N	N/A	N/A	N/A	\$1,712,094	\$1,369,675	\$1,037,006	N/A
FAIRVIEW HEIGHTS	MARKET PLACE, PHASE 3	100' E/O COMMERCE DR TO 200' W/ OF DSW/KIMCO ENTR RESURFACING - SIDEWALK (6') - RD DIET (4 TO 2 LNS) - BK LN	ST. CLAIR	6857-21 & 6857A-23	17-00042-02-RS	N	Y	0.15	\$585,000	\$320,250	\$455,630	\$74,000	\$74,000	\$246,250
GODFREY	PEARL STREET	RAILROAD CROSSING IMPROVEMENTS -	MADISON	5996A-19	19-00032-01-FL	N	N	0.1	\$450,000	\$450,000	\$472,783	\$472,783	\$22,783	(\$22,783)
GRANITE CITY	NIEDRINGHAUS AVENUE, PHASE 2	NIEDRINGHAUS AVE: CLEVELAND-DELMAR; EDISON AVE: NIEDRINGHAUS-19TH; - DELMAR AVE: 20TH- 19TH; 19TH: DELMAR-STATE - STREETSCAPE	MADISON	5499-11	10-00191-00-LS	N	N	0.2	\$1,708,134	\$1,298,800	\$1,711,686	\$1,155,686	\$656	\$143,114
HIGHLAND	BROADWAY (IL 160) STREETSCAPE IMPROVEMENTS, PH 1	LAUREL ST TO POPLAR ST - STREETSCAPE - LIGHTING	MADISON	6890C-19	18-00072-00-LS	N	Y	0.45	\$1,810,100	\$1,221,680	\$1,920,198	\$1,151,678	\$7,033	\$70,002
IDOT	BRIDGE PAINTING AT VARIOUS LOCATIONS	I-255 AT IL 162; IL 157 AT BURDICK BRANCH CREEK; - I-270 AT MAIN ST/GLEN CARBON RD	MADISON	7221E-22	C-98-108-21	N	N	0.3	\$700,000	\$572,000	\$1,267,200	\$1,140,480	\$510,480	(\$568,480)
IDOT	I-255	RAMP 1 & ROADWAY B JUST N OF I-55/70 - BRIDGE PAINTING	MADISON	7146A-21	C-98-043-21	N	N	0.1	\$750,000	\$600,000	\$698,289	\$628,460	\$223,460	(\$28,460)
IDOT	I-255 (ITS 2016-1)	IL 15 (MP 17.3) TO MOUSETTE (MP 15.1) - INSTALL FIBEROPTIC CABLE, 1 CCTV CAMERA, DYN. MSG. SIGN	ST. CLAIR	6641-16	C-98-061-15	N	N	2.2	\$561,545	\$449,236	\$834,902	\$667,921	\$5,520	(\$218,685)
IDOT	I-255/US 50	JEFFERSON BARRACKS BRIDGE (OVER MISSISSIPPI RIVER) - PAYMENT TO MODOT	MULTI-STATE	6936LL-22	C-98-076-22	N	N	0.1	\$23,750,000	\$21,375,000	\$47,500,000	\$21,375,000	\$21,375,000	\$0
IDOT	I-270	AT MERIDIAN RD - BRIDGE PAINTING	MADISON	7221T-23	C-98-108-21	N	N	0.1	\$360,000	\$324,000	\$539,165	\$485,248	\$485,248	(\$161,248)
IDOT	I-270	MISSISSIPPI RIVER BRIDGE N/O GRANITE CITY - BRIDGE DECK SEALING	MULTI-STATE	5669-16	8-00348-0000/1	N	N	0.1	\$300,000	\$270,000	\$135,255	\$91,761	\$52,801	\$178,239
IDOT	I-270	OVER MISSISSIPPI RIVER - NEW INTERSTATE BRIDGE (ENGINEERING ONLY)	MULTI-STATE	6446-15	P-98-001-15 & D- 98-001-18	N	N	1.2	\$17,079,000	\$15,371,100	\$11,548,653	\$6,010,728	\$1,000,195	\$9,360,372
IDOT	I-270 / IL 255	SB IL 255 N OF I-270 & EB I-270 AT CHAIN OF ROCKS CANAL BRIDGE - INSTALL DYNAMIC MESSAGE SIGNS	MADISON	6686X-21	C-98-104-21	N	N	0	\$1,775,000	\$1,598,000	\$1,372,735	\$1,235,460	(\$362,040)	\$362,540
IDOT	I-55	AT IL 143 - HIGH MAST LIGHT TOWER REPLACEMENT	MADISON	7100M-21	C-98-162-18	N	N	0.1	\$557,000	\$501,300	\$619,333	\$557,399	\$132,517	(\$56,099)

		Project Information							As Progran	nmed in TIP	Actual Bud	get to Date	Obligation	- Federal Funds
Sponsor		Description	County	TIP#	Sponsor #	Bike Elements	Ped Elements	Length (Miles)	Total Project Cost	Total Federal Cost	Total Project Cost	Total Federal Cost	Federal Funds Obligated in FY 2023 (10/1/22-9/30/23)	Remaining
IDOT	I-55/70/ US 40	B & O, CONRAIL & TRRA RR IN EAST ST LOUIS - BRIDGE JOINT REPLACEMENT/REPAIR	ST. CLAIR	6671AA-23	C-98-058-23	N	N	0.1	\$2,100,000	\$1,890,000	\$1,421,828	\$1,279,643	\$1,279,643	\$610,357
IDOT	I-55/I-64/US 40/IL 3/I-70	MISSISSIPPI RIVER TO E OF I-64 (TRI-LEVEL INTERCHANGE) - LIGHTING	ST. CLAIR	6987I-22	C-98-027-20	N	N	3.16	\$8,000,000	\$7,200,000	\$8,000,000	\$7,200,000	\$7,200,000	\$0
IDOT	I-64	AT IL 111 - BRIDGE REPLACEMENT - DIAMOND INTERCHANGE	ST. CLAIR	6803-17	C-98-084-20	N	N	0.1	\$52,900,000	\$40,248,000	\$1,387,655	\$1,248,889	\$358,323	\$38,999,111
IDOT	I-70	APPROACH TO MISSISSIPPI RIVER - BRIDGE JOINT REPAIR	ST. CLAIR	7146F-21	C-98-079-21	N	N	0.1	\$1,000,000	\$900,000	\$1,285,390	\$1,156,851	\$79,200	(\$256,851)
IDOT	I-70	IL APPROACH TO MISSISSIPPI R (EASTBOUND) - BRIDGE JOINT REPAIR	ST. CLAIR	71460-21	C-98-144-20	N	N	0.1	\$1,000,000	\$900,000	\$1,161,676	\$1,045,507	\$68,586	(\$145,507)
IDOT	IL 111/IL 111A	0.1 MI S OF HORSESHOE LAKE RD TO ST CLAIR CO LINE - RESURFACING	MADISON	6987S-23	C-98-064-21	N	N	3.81	\$6,500,000	\$5,200,000	\$5,141,000	\$4,112,800	\$16,888	\$1,087,200
IDOT	IL 111/IL 140	ANNEX ST TO 0.1 MI W OF IL 111 - RESURFACING	MADISON	7146P-22	C-98-044-22	N	N	4.61	\$6,500,000	\$5,200,000	\$4,817,439	\$3,853,951	\$146,451	\$1,346,049
IDOT	IL 13	AT IL 15 & EB IL15 RAMP SW OF BELLEVILLE - BRIDGE PAINTING	ST. CLAIR	7221C-21	C-98-107-21	N	N	0.1	\$573,000	\$458,000	\$607,648	\$486,118	\$52,589	(\$28,118)
IDOT	IL 13/IL 15	0.4 MI EAST OF IL 159 TO ROGERS DR. IN FREEBURG - RESURFACING	ST. CLAIR	7221G-22	C-98-058-21	N	N	5.7	\$6,800,000	\$5,440,000	\$5,690,663	\$4,552,531	\$246,011	\$887,469
IDOT	IL 140	MONUMENT AVE TO TERRA DR IN ALTON - RESURFACING, ADA IMPROVEMENTS	MADISON	7100F-22	C-98-121-20.	N	Y	0.59	\$1,300,000	\$1,040,000	\$1,942,525	\$1,536,305	\$1,536,305	(\$496,305)
IDOT	IL 143	US 40 TO BOND COUNTY LINE - RESURFACING	MADISON	7146Q-22	C-98-059-21	N	N	1.85	\$900,000	\$720,000	\$724,551	\$579,641	\$60,304	\$140,360
IDOT	IL 143/IL 160/US 40	0.1 MI E OF IL 143 W JCT (WALNUT ST) TO IL 143 E JCT - RESURFACING	MADISON	7146R-22	C-98-060-21	N	N	3.53	\$1,800,000	\$1,440,000	\$2,081,234	\$1,664,987	\$127,804	(\$224,987)
IDOT	IL 15	AT IL 163 - INTERSECTION IMPROVEMENT, TRAFFIC SIGNAL REPLACEMENT	ST. CLAIR	6886F-19	C-98-269-18	N	N	0.1	\$250,000	\$200,000	\$742,811	\$594,249	\$12,000	(\$394,249)
IDOT	IL 157	ST LOUIS ST TO S UNIVERSITY DR - RESURFACING	MADISON	6987V-23	C-98-024-20	N	N	4.61	\$9,850,000	\$7,880,000	\$9,005,651	\$6,947,546	\$6,947,546	\$932,454
IDOT	IL 157	STATE ST IN E ST LOUIS TO PETROFF DR IN CASEYVILLE - RESURFACING	ST. CLAIR	6986X-21	C-98-212-18	N	N	2.09	\$4,100,000	\$3,280,000	\$3,878,667	\$3,102,933	\$20,822	\$177,067
IDOT	IL 159	0.1 MI N/O CENTER GROVE RD (EDWARDSVILLE) TO KINLOCH AVE (COLLINSVILLE) - RESURFACING, ADA IMPROVEMENTS	MADISON	6987N-22	C-98-028-20	N	Y	6.82	\$12,200,000	\$9,760,000	\$13,611,897	\$10,889,515	\$10,889,515	(\$1,129,515)
IDOT	IL 159	ALEXA DR TO 0.1 MI S OF DOUGLAS AVE IN BELLEVILLE - RESURFACING; ADA IMPROVEMENTS	ST. CLAIR	6987W-23	C-98-086-19	N	N	0.94	\$2,400,000	\$1,920,000	\$3,180,634	\$2,544,505	\$2,544,505	(\$624,505)
IDOT	IL 161	ST CLAIR AVE TO 0.1 MI E OF DUTCH HOLLOW RD - RESURFACING	ST. CLAIR	7146U-22	C-98-045-22	N	N	1.73	\$2,100,000	\$1,680,000	\$1,954,769	\$1,563,815	\$142,019	\$116,185
IDOT	IL 163	IL 157 TO SOUTH PRAIRIE DUPONT CREEK - SHOULDERS	ST. CLAIR	6686V-20	C-98-110-19	N	N	4.6	\$2,000,000	\$1,800,000	\$2,571,391	\$2,314,251	\$1,283,751	(\$514,251)
IDOT	IL 255	IL 143 TO 0.1 MI N/O SEMINARY RD - RESURFACING	MADISON	7221U-23	C-98-087-22	N	N	9.7	\$24,000,000	\$19,200,000	\$16,000,000	\$12,800,000	\$12,800,000	\$6,400,000
IDOT	IL 255	OVER CAHOKIA DIVERSION CANAL - BRIDGE REPAIR AND RESURFACING	MADISON	6988L-20	C-98-055-20	N	N	0.1	\$2,400,000	\$1,920,000	\$1,378,581	\$1,102,865	\$90,433	\$817,135
IDOT	IL 3	0.8 MI N/O MONSANTO AVE TO 0.1 MI S/0 RUBY ST - RESURFACING	ST. CLAIR	6986Y-22	C-98-157-18	N	N	3.66	\$6,500,000	\$5,200,000	\$7,778,069	\$6,222,455	\$371,037	(\$1,022,455)
IDOT	IL 3	AT DELMAR AVE & PIERCE LN - UTILITY ADJ; INTERSECTION RECONSTRUCTION	MADISON	6526-15	C-98-290-18	N	N	0.1	\$13,000,000	\$10,100,000	\$822,220	\$657,775	\$99,838	\$9,442,225
IDOT	IL 3	I-255 TO GILMORE LAKE RD - RESURFACING	MONROE	6987R-23	C-98-021-20	N	N	5.72	\$8,900,000	\$7,120,000	\$11,256,111	\$9,004,888	\$1,564,888	(\$1,884,888)
IDOT	IL 3 RELOCATION	0.1 MI S OF RIVER PARK CONNECTOR TO MONSANTO AVE - CONNECTOR IN EAST ST. LOUIS - PE (PHASE I & II) RR FLAGGER	ST. CLAIR	6988A-21	P-98-005-21	N	N	1.1	\$128,450,000	\$96,680,000	\$6,485,296	\$5,188,236	\$5,188,236	\$91,491,764

		Project Information	1						As Progran	nmed in TIP	Actual Bud	get to Date	Obligation	- Federal Funds
Sponsor	Title	Description	County	TIP#	Sponsor #	Bike	Ped Elements	Length (Miles)	Total Project	Total Federal	Total Project	Total Federal	Federal Funds Obligated in FY 2023	Remaining
IDOT	IL 3/ IL 111	IL 3 AT SEMINARY; IL 3 AT IL 143; IL 111 AT HORSESHOE LAKE RD - IL 143 AT BUCHANAN ST - TRAFFIC SIGNAL MODERNIZATION	MADISON	7146L-21	C-98-088-21	N	N	0.5	\$100,000	\$80,000	\$139,286	Cost \$111,429	(10/1/22-9/30/23) \$2,000	(\$31,429)
IDOT	IL 3/IL 111/HOMER M ADAMS PKWY	ALBY ST TO BROADWAY ST IN ALTON - RESURFACING, PATCHING	MADISON	6987C-21	C-98-198-18	N	N	4.75	\$5,500,000	\$4,400,000	\$7,101,449	\$5,681,159	\$180,226	(\$1,281,159)
IDOT	IL 3/IL 15/IL 157/ IL 140/US 50	AT MONSANTO AVE, IL 157, RACEHORSE RD, KAZILEK ST, STANLEY RD, SMILEY ST - TRAFFIC SIGNAL REPAIR & REPLACEMENT	MULTI-COUNTY-I	7100X-21	C-98-145-20	N	N	0.2	\$574,000	\$459,200	\$708,068	\$566,454	\$184,949	(\$107,254)
IDOT	IL 4	AT US 40/1.5 MI W OF ST. JACOB - BRIDGE PAINTING	MADISON	7221R-23	C-98-155-22	N	N	0.1	\$825,000	\$660,000	\$694,976	\$555,980	\$555,980	\$104,020
IDOT	INSTALLATION OF TRAFFIC SIGNAL INDICATIONS	AT 38 INTERSECTIONS IN MADISON MONROE & ST CLAIR COS - INSTALL RIGHT/LEFT ARROWS	MULTI-COUNTY-I	5037Y-15	C-98-029-15	N	N	0	\$705,000	\$634,393	\$868,007	\$781,206	\$66,097	(\$146,813)
IDOT	MARTIN LUTHER KING JR. BRIDGE (ILL AVE. / FAP799)	MLK BRIDGE IN EAST ST. LOUIS - BRIDGE DECK SEALING - INC. \$85,000 FROM MODOT	MULTI-STATE	5672A-23	C-98-080-21	N	N	0.2	\$170,000	\$136,000	\$86,832	\$36,386	\$36,386	\$99,614
IDOT	PAVEMENT MARKING	AT VARIOUS LOCATIONS IN MADISON COUNTY -	MADISON	6686Y-21	C-98-133-21	N	N	0	\$600,000	\$540,000	\$805,457	\$724,911	\$64,911	(\$184,911)
IDOT	TRAFFIC SIGNAL MODERNIZATION AT VARIOUS LOCATIONS	IL 3 AT IL 143; IL 3/111 AT BLOOMER DR. AND IL 140; - IL 157 AT PARIS AVE. AND LAZERCHEFF DR.	MULTI-COUNTY-I	7221F-22	C-98-067-22	N	N	0.5	\$660,000	\$528,000	\$995,542	\$796,434	\$412,434	(\$268,434)
IDOT	US 40	IL 4 TO WALNUT ST IN HIGHLAND - RESURFACING	MADISON	6987U-23	C-98-020-20	N	N	6.87	\$5,400,000	\$4,320,000	\$6,043,584	\$4,834,865	\$4,834,865	(\$514,865)
IDOT	US 67 (CLARK BRIDGE)	OVER MISSISSIPPI RIVER - INSPECTION OF CABLE STAY (INCLUDES. \$750K FROM MODOT)	MULTI-STATE	6987B-23		N	N	0.5	\$1,500,000	\$1,200,000	\$2,154,048	\$861,619	\$861,619	\$338,381
IDOT	US 67/IL 111	0.1 MI N/O AIRPORT RD TO IL 3 - RESURFACING - WINTER LN TO SOUTHMOOR RD IN GODFREY - ADA IMPROVEMENTS	MADISON	7143A-21	C-98-300-18	N	Υ	1.68	\$5,000,000	\$4,000,000	\$6,034,053	\$4,827,242	\$4,827,242	(\$827,242)
IDOT	US 67/IL 111/IL 143	LARS HOFFMAN CROSSING TO IL 140/IL 143 - TRAFFIC SIGNAL MODIFICATION	MADISON	7144B-21	C-98-071-21	N	N	6.93	\$982,000	\$883,800	\$1,099,266	\$989,339	\$239,304	(\$105,539)
IDOT	VARIOUS LOCATIONS IN MADISON COUNTY	GUARDRAIL REPLACEMENT -	MADISON	7144D-22	C-98-041-23	N	N	0	\$1,700,000	\$1,530,000	\$3,468,665	\$3,121,796	(\$658,204)	(\$1,591,796)
IDOT	WEST HIGHWAY 50	EB I-64 RAMPS TO 0.1 MI W/O SCHANTZ RD - RESURFACING	ST. CLAIR	7146E-21	C-98-081-21	N	N	0.33	\$1,000,000	\$800,000	\$1,216,407	\$973,125	\$5,206	(\$173,125)
MADISON COUNTY	RENKEN ROAD	WASHINGTON ST TO 0.1 MI W/O TIMBERVIEW DR - RESURFACING	MADISON	6575M-23	19-00077-03-RS	N	N	6.4	\$1,949,438	\$1,399,438	\$2,150,000	\$1,600,000	\$1,600,000	(\$200,562)
MADISON COUNTY	SILVER CREEK ROAD	OVER TRIBUTARY OF SILVER CREEK - REPLACE BRIDGE	MADISON	6574F-20	16-18113-00-BR	N	N	0.1	\$800,000	\$640,000	\$1,200,000	\$1,200,000	\$1,200,000	(\$560,000)
MADISON COUNTY TRANSIT DISTRICT	RIDEFINDERS MARKETING & OUTREACH - 2021 - IL	INCREASE AWARENESS, INTEREST, AND PARTICIPATION - IN RIDEFINDERS BY EMPLOYERS AND COMMUTERS	MULTI-STATE	7142E-21		N	N	0	\$300,000	\$300,000	\$300,000	\$300,000	\$300,000	\$0
MARYVILLE	KEEBLER ROAD	OLD KEEBLER RD TO 600' SOUTH OF IL 162 - RESURFACING - SIDEWALK (6')	MADISON	6859-21, 6985L-23, & 6985LL-22	17-00018-00-RS	N	Y	0.70	\$1,069,115	\$641,469	\$953,570	\$641,470	\$641,470	(\$1)
MONROE COUNTY	OLD ROUTE 156	OVER DRAINAGE CANAL - (NEAR W RD IN VALMEYER) - REPLACE BRIDGE	MONROE	6574R-22	21-00084-00-BR	N	N	0.1	\$500,000	\$400,000	\$608,566	\$491,359	\$491,359	(\$91,359)
O'FALLON	E. STATE STREET/OLD VINCENNES TRAIL	STATE: N. SMILEY ST TO 7 HILLS; OLD VIN: 7 HILLS TO SCOTT-TROY - RESURFACING - CURB RAMPS	ST. CLAIR	7215J-25	21-00073-00-RS	N	Y	1.57	\$826,500	\$528,800	\$786,500	\$528,800	\$528,800	\$0
O'FALLON	SIMMONS ROAD BRIDGE	OVER OGLES CREEK - REPLACE BRIDGE	ST. CLAIR	6985M-23 & 6985MM-23	19-00053-03-BR	N	N	0.1	\$991,000	\$674,250	\$991,000	\$674,250	\$674,250	\$0
SAUGET	SAUGET BUSINESS BOULEVARD	CURTISS-STEINBERG DR TO MOUSETTE LN - LIGHTING	ST. CLAIR	6934J-22 & 6934JJ-22	18-00009-05-SP	N	N	2.1	\$913,302	\$595,914	\$850,001	\$595,914	\$595,914	\$0
ST. CLAIR COUNTY	FRANK SCOTT PARKWAY	AT NORTH BELT WEST - ADD LEFT TURN LANES - EXTEND TWTL S/O INTERSECTION	ST. CLAIR	6935A-19	18-00290-11-TL	N	N	0.18	\$327,156	\$249,325	\$258,011	\$206,406	\$206,406	\$42,919

		Project Information							As Program	med in TIP	Actual Bud	get to Date	Obligation	Federal Funds
Sponsor	Title	Description	County	TIP#	Sponsor #	Bike Elements	Ped Elements	Length (Miles)	Total Project Cost	Total Federal Cost	Total Project Cost	Total Federal Cost	Federal Funds Obligated in FY 2023 (10/1/22-9/30/23)	Remaining
ST. CLAIR COUNTY	IMBS STATION ROAD	OVER PRAIRIE DUPONT CREEK - REPLACE BRIDGE	ST. CLAIR	6574S-24	18-00141-03-BR	N	N	0.1	\$1,682,000	\$1,345,000	\$1,714,551	\$1,345,000	\$1,345,000	\$0
TROY	EAST CLAY STREET	HICKORY ST/STAUNTON RD TO N. DEWEY ST - RECONSTRUCTION - SIDEWALK (5')	MADISON	6862-21, 6862A-22, & 6934M-22	17-00031-01-PV	N	Y	0.32	\$1,083,990	\$676,492	\$1,268,001	\$677,001	\$677,001	(\$509)
WATERLOO	MOORE STREET, PHASE 7	IL 3 TO 960' N/O COLUMBIA AVE - RECONSTRUCTION - SHARED USE PATH (8')	MONROE	7141K-24 & 7141KK-23	20-00032-06-PV	Υ	Y	0.19	\$1,728,069	\$495,154	\$1,168,194	\$45,154	\$45,154	\$450,000

Projects Obligating Federal Transit Administration Funds

		Project Information							As Progran	nmed in TIP	Actual Bud	get to Date	Obligation	Federal Funds
Sponsor	Title	Description	County	TIP#	Sponsor #	Bike Elements	Ped Elements	Length (Miles)	Total Project Cost	Total Federal Cost	Total Project Cost	Total Federal Cost	Federal Funds Obligated in FY 2023 (10/1/22-9/30/23)	Remaining to be Obligated
BI-STATE DEVELOPMENT/ METRO	BUS/PARATRANSIT MAINTENANCE	N/A	MULTI-STATE	6891B-21	PM2100	N	N	0	\$80,000,000	\$64,000,000	\$60,000,000	\$48,000,000	\$16,000,000	\$16,000,000
BI-STATE DEVELOPMENT/ METRO	CALL-A-RIDE VAN REPLACEMENT - 2022 (A)	REPLACE NINE CALL-A-RIDE VANS	MULTI-COUNTY-M	6939A-22	N/A	N	N	0	\$1,214,888	\$971,910	\$1,214,888	\$971,910	\$971,910	\$0
BI-STATE DEVELOPMENT/ METRO	CALL-A-RIDE VAN REPLACEMENT - 2022 (B)	REPLACE EIGHT (8) CALL-A-RIDE VANS	MULTI-COUNTY-M	6916-22	N/A	N	N	0	\$1,440,000	\$1,152,000	\$1,440,000	\$1,152,000	\$1,152,000	\$0
BI-STATE DEVELOPMENT/ METRO	CALL-A-RIDE VAN REPLACEMENT - 2022 (B)	REPLACE NINE CALL-A-RIDE VANS	MULTI-COUNTY-M	6939B-22	N/A	N	N	0	\$1,214,888	\$971,910	\$1,214,888	\$971,910	\$971,910	\$0
BI-STATE DEVELOPMENT/ METRO	CALL-A-RIDE VAN REPLACEMENT - 2023 (A)	REPLACE EIGHT CALL-A-RIDE VANS	MULTI-COUNTY-M	7103A-23	N/A	N	N	0	\$1,035,440	\$828,352	\$1,035,440	\$828,352	\$828,352	\$0
BI-STATE DEVELOPMENT/ METRO	CALL-A-RIDE VAN REPLACEMENT - 2023 (B)	REPLACE NINE CALL-A-RIDE VANS	MULTI-COUNTY-M	7103B-23	N/A	N	N	0	\$1,164,870	\$931,896	\$1,164,870	\$931,896	\$931,896	\$0
BI-STATE DEVELOPMENT/ METRO	DEMAND RESPONSE PROGRAM EXPANSION	N/A	MULTI-COUNTY-M	7152A-21	N/A	N	N	0	\$520,000	\$364,000	\$520,000	\$364,000	\$364,000	\$0
BI-STATE DEVELOPMENT/ METRO	EMPLOYEE TRAINING	DE-ESCALATION TRAINING FOR EMPLOYEES	MULTI-COUNTY-M	6891L-21	CP0201	N	N	0	\$250,000	\$187,500	\$250,000	\$187,500	\$187,500	\$0
BI-STATE DEVELOPMENT/ METRO	FACILITY MAINTENANCE REHAB AND EQUIPMENT	N/A	MULTI-STATE	6891M-22	CP6490;CP9994;CP 9335	N	N	0	\$25,112,938	\$20,090,350	\$2,217,703	\$1,774,163	\$1,774,163	\$18,316,187
BI-STATE DEVELOPMENT/ METRO	FACILITY REHABILITATION AND EQUIPMENT	N/A	ST. CLAIR	6799-18	OF1805,1810,1820	N	N	0	\$7,347,418	\$5,877,934	\$5,060,123	\$4,048,098	\$490,455	\$1,829,836
BI-STATE DEVELOPMENT/ METRO	FACILITY REHABILITATION AND EQUIPMENT	N/A	MULTI-STATE	6891F-21	CP3011; CP0801; CP11	N	N	0	\$23,918,442	\$19,134,754	\$12,122,923	\$9,697,938	\$9,104,047	\$9,436,816
BI-STATE DEVELOPMENT/ METRO	INFORMATION TECHNOLOGY UPGRADES	N/A	MULTI-STATE	6891A-19	H1920;1915;2100	N	N	0	\$15,754,719	\$12,603,774	\$5,250,000	\$4,200,000	\$4,200,000	\$8,403,774
BI-STATE DEVELOPMENT/ METRO	LRV UPGRADES AND EQUIPMENT	N/A	MULTI-STATE	6688B-17	WO1690,1790,1890	N	N	0	\$86,663,493	\$69,330,795	\$43,871,514	\$35,097,211	\$35,097,211	\$34,233,584
BI-STATE DEVELOPMENT/ METRO	METROLINK ALIGNMENT AND STATION IMPROVEMENTS	N/A	ST. CLAIR	6800A-18	ML1805,1810,1820	N	N	0	\$9,157,119	\$7,325,695	\$1,366,090	\$1,092,871	\$480,000	\$6,232,824
BI-STATE DEVELOPMENT/ METRO	METROLINK IMPROVEMENTS	TRACK REHABILITATION	MULTI-STATE	5931-14	ML1420;ML1540,y, z;PM	N	N	0	\$640,863	\$512,690	\$200,000	\$160,000	\$160,000	\$352,690
BI-STATE DEVELOPMENT/ METRO	METROLINK ROW AND STATION IMPROVEMENTS	N/A	ST. CLAIR	6891I-21	CP1002,CP1402,CP 2602	N	N	0	\$20,634,815	\$16,507,852	\$6,282,434	\$5,025,947	\$5,025,947	\$11,481,905
BI-STATE DEVELOPMENT/ METRO	METROLINK ROW IMPROVEMENTS	N/A	MULTI-STATE	5927A-16	ML1670,y,z;ML168 0,d,	N	N	0	\$24,472,045	\$19,577,637	\$133,338	\$106,670	\$106,670	\$19,470,967
BI-STATE DEVELOPMENT/ METRO	METROLINK ROW IMPROVEMENTS	N/A	MULTI-STATE	6440-15	ML1550,d,z;ML156 0,d,	N	N	0	\$9,418,541	\$7,534,833	\$2,586,768	\$2,069,414	\$2,069,414	\$5,465,419
BI-STATE DEVELOPMENT/ METRO	METROLINK ROW MAINTENANCE	N/A	MULTI-STATE	5930G-15	PM1520;PM6000,c,	N	N	0	\$7,160,256	\$5,728,205	\$8,594,498	\$6,875,598	\$6,875,598	(\$1,147,393)

Projects Obligating Federal Transit Administration Funds

		Project Information							As Progran	nmed in TIP	Actual Bud	lget to Date	Obligation	Federal Funds
Sponsor	Title	Description	County	TIP#	Sponsor #	Bike Elements	Ped Elements	Length (Miles)	Total Project Cost	Total Federal Cost	Total Project Cost	Total Federal Cost	Federal Funds Obligated in FY 2023 (10/1/22-9/30/23)	Remaining to be Obligated
BI-STATE DEVELOPMENT/ METRO	METROLINK ROW REHAB AND MAINTENANCE	N/A	MULTI-STATE	68910-22	CP3657;CP8056;CP 4659	N	N	0	\$33,949,333	\$27,159,466	\$4,689,354	\$3,751,483	\$3,751,483	\$23,407,983
BI-STATE DEVELOPMENT/ METRO	METROLINK STATION AND ROW IMPROVEMENTS	N/A	ST. CLAIR	6891J-21	CP2502,CP1302,CP 1501	N	N	0	\$14,775,767	\$11,820,614	\$2,389,600	\$1,911,680	\$1,911,680	\$9,908,934
BI-STATE DEVELOPMENT/ METRO	NON REVENUE VEHICLE REPLACEMENT	N/A	MULTI-STATE	6801-18	SV1820,1830,1900	N	N	0	\$15,247,080	\$12,197,664	\$2,918,000	\$2,334,400	\$2,334,400	\$9,863,264
BI-STATE DEVELOPMENT/ METRO	REVENUE VEHICLE REPLACEMENT	BUS/BUS FACILITY FORMULA	MULTI-STATE	6891C-21	RV2145	N	N	0	\$14,157,538	\$11,326,030	\$9,367,690	\$6,908,665	\$6,908,665	\$4,417,365
BI-STATE DEVELOPMENT/ METRO	REVENUE VEHICLES	CALL-A-RIDE VANS	MULTI-COUNTY-M	5925D-16	RV1600,z;SC1600;R V17	N	N	0	\$4,562,500	\$3,650,000	\$625,000	\$500,000	\$500,000	\$3,150,000
BI-STATE DEVELOPMENT/ METRO	SAFETY AND SECURITY	N/A	MULTI-STATE	6891D-19	SC1845;1945;2045	N	N	0	\$15,438,059	\$12,350,447	\$2,219,000	\$1,775,200	\$1,775,200	\$10,575,247
CHALLENGE UNLIMITED	OPERATING ASSISTANCE	N/A	MADISON	7225A-22	N/A	N	N	0	\$166,909	\$166,909	\$166,909	\$166,909	\$161,286	\$0
CITY SENIORS	OPERATING ASSISTANCE	N/A	ST. LOUIS CITY	7225B-22	N/A	N	N	0	\$91,882	\$91,882	\$91,882	\$91,882	\$91,882	\$0
COMMUNITY LIVING	OPERATING ASSISTANCE	N/A	ST. CHARLES	7225C-22	N/A	N	N	0	\$84,587	\$84,587	\$84,587	\$84,587	\$84,587	\$0
EASTERSEALS MIDWEST	OPERATING ASSISTANCE	N/A	MULTI-COUNTY-M	7225D-22	N/A	N	N	0	\$75,023	\$75,023	\$75,023	\$75,023	\$75,023	\$0
ITN GATEWAY - ST. LOUIS	OPERATING ASSISTANCE	N/A	ST. LOUIS	7152C-21	N/A	N	N	0	\$58,700	\$29,350	\$58,700	\$29,350	\$39,350	\$0
ITN GATEWAY-ST. CHARLES	OPERATING ASSISTANCE	N/A	ST CHARLES	7152B-21	N/A	N	N	0	\$81,850	\$40,925	\$81,850	\$40,925	\$40,925	\$0
MADISON COUNTY TRANSIT DISTRICT	FACILITIES IMPROVEMENTS	N/A	MADISON	5165-10	IL-2021-028	N	N	0	\$700,000	\$560,000	\$21,579	\$640,000	\$240,000	(\$80,000)
MADISON COUNTY TRANSIT DISTRICT	GRANITE CITY TRANSIT STATION	RENOVATION	MADISON	7145P-21	IL-2021-028	N	N	0	\$500,000	\$400,000	\$500,000	\$400,000	\$400,000	\$0
MADISON COUNTY TRANSIT DISTRICT	PROJECT ADMINISTRATION	FY 2022	MADISON	7145E-21	IL-2021-028	N	N	0	\$250,000	\$200,000	\$19,197	\$32,000	\$32,000	\$168,000
NORTHSIDE YOUTH & SENIOR SERVICES	OPERATING ASSISTANCE	N/A	ST. LOUIS CITY	7225E-22	N/A	N	N	0	\$65,700	\$65,700	\$65,700	\$65,700	\$65,700	\$0
OATS	OPERATING ASSISTANCE	N/A	MULTI-COUNTY-M	7225F-22	N/A	N	N	0	\$50,000	\$50,000	\$50,000	\$50,000	\$50,000	\$0
OATS	OPERATING ASSISTANCE	N/A	MULTI-COUNTY-M	7152F-21	N/A	N	N	0	\$50,000	\$25,000	\$50,000	\$25,000	\$25,000	\$0
OATS/JEFF CO EXPRESS	OPERATING ASSISTANCE	N/A	JEFFERSON	7152D-21	N/A	N	N	0	\$336,780	\$168,390	\$336,780	\$168,390	\$168,390	\$0
PONYBIRD	OPERATING ASSISTANCE	N/A	JEFFERSON	7225G-22	N/A	N	N	0	\$85,325	\$85,325	\$85,325	\$85,325	\$85,325	\$0
SOUTHSIDE WELLNESS	OPERATING ASSISTANCE	N/A	MULTI-COUNTY-M	7225H-22	N/A	N	N	0	\$84,586	\$84,586	\$84,586	\$84,586	\$84,586	\$0
STL SOCIETY FOR BLIND	OPERATING ASSISTANCE	N/A	MULTI-COUNTY-M	7152E-21	N/A	N	N	0	\$167,480	\$83,740	\$167,480	\$83,740	\$83,740	\$0

Appendix A – Definition of 23 CFR 450.334

§450.334 Annual listing of obligated projects

- (a) In metropolitan planning areas, on an annual basis, no later than 90 calendar days following the end of the program year, the State, public transportation operator(s), and the MPO shall cooperatively develop a listing of projects (including investments in pedestrian walkways and bicycle transportation facilities) for which funds under 23 U.S.C. or 49 U.S.C. Chapter 53 were obligated in the preceding program year.
- (b) The listing shall be prepared in accordance with §450.314(a) and shall include all federally funded projects authorized or revised to increase obligations in the preceding program year, and shall at a minimum include the TIP information under §450.326(g)(1) and (4) and identify, for each project, the amount of Federal funds requested in the TIP, the Federal funding that was obligated during the preceding year, and the Federal funding remaining and available for subsequent years.
- (c) The listing shall be published or otherwise made available in accordance with the MPO's public participation criteria for the TIP.

Appendix B - Advance Construction - Illinois

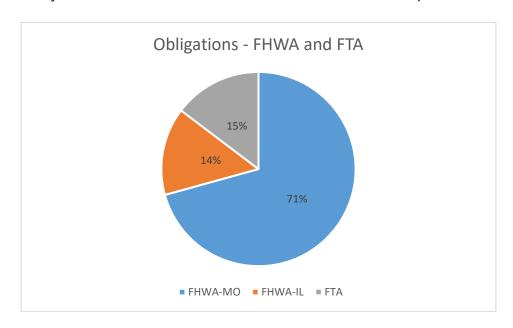
The list on the following page shows projects included in the FY 2023-2026 Transportation Improvement Program that used advance construction (AC). Advance construction is a technique that allows a state DOT to initiate a project using non-federal funds while preserving eligibility for future federal-aid funds. After an AC project is authorized, the state may convert the project to regular federal-aid funding provided federal funds are made available for the project. This practice is used in anticipation of future federal funds. This list shows the amount expected to be convert to federal funds (Future Federal Cost).

Projects Utilizing Advance Construction - Illinois

		Project Information							As Program	nmed in TIP	Actual Total Project Cost to	Future Federal	Anticipated Future Federal
Sponsor	Title	Description	County	TIP#	Sponsor #	Bike Elements	Ped Elements	Length (Miles)	Total Project Cost	Total Federal Cost	Date	Cost	Fund Type
EDWARDSVILLE	UNIVERSITY DRIVE, PHASE 1	IL 157 TO DEVON CT - RESURFACING - SIDEWALKS(5') - RECONSTRUCTION	MADISON	6985G-23	19-00113-00-PV	N	Υ	0.21	\$617,859	\$337,769	\$721,226	\$312,198	STP-S
FAIRVIEW HEIGHTS	MARKET PLACE, PHASE 3	100' E/O COMMERCE DR TO 200' W/ OF DSW/KIMCO ENTR RESURFACING - SIDEWALK (6') - RD DIET (4 TO 2 LNS) - BK LN	ST. CLAIR	7-21 & 6857A	17-00042-02-RS	N	Y	0.15	\$585,000	\$320,250	\$455,630	\$246,250	STP-S
IDOT	IL 157	ST LOUIS ST TO S UNIVERSITY DR - RESURFACING	MADISON	6987V-23	C-98-024-20	N	N	4.61	\$9,850,000	\$7,880,000	\$9,005,651	\$256,972	NHPP
MONROE COUNTY	OLD ROUTE 156	OVER DRAINAGE CANAL - (NEAR W RD IN VALMEYER) - REPLACE BRIDGE	MONROE	6574R-22	21-00084-00-BR	N	N	0.1	\$500,000	\$400,000	\$608,566	\$86,852	STP-B
WATERLOO	MOORE STREET, PHASE 7	IL 3 TO 960' N/O COLUMBIA AVE - RECONSTRUCTION - SHARED USE PATH (8')	MONROE	7141K-24 & 7141KK-23	20-00032-06-PV	Υ	Y	0.19	\$1,728,069	\$495,154	\$1,168,194	\$404,846	HIP

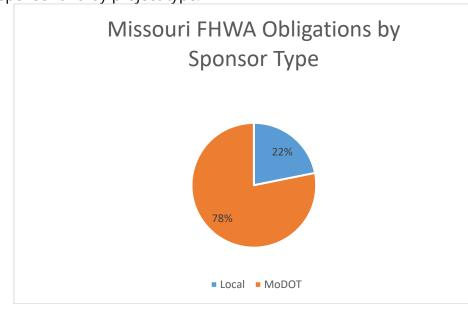
Appendix C – Summary of Obligations

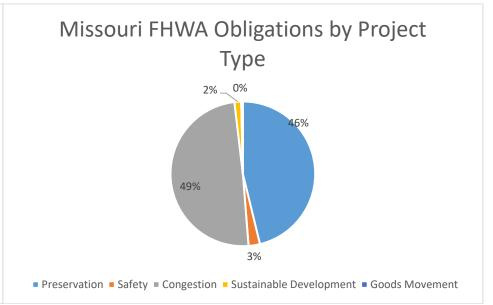
The following pages provides a summary of obligated projects by state and funding type. For the entire region in FY 2023, \$722 million in federal funds were obligated with \$510 million in FHWA funding in Missouri, \$105 million in FHWA funding in Illinois (including advance construction), and \$106 million in bi-state FTA funding (including Bi-State Development/Metro, Madison County Transit District, and senior/disabled transit service providers).



MISSOURI - FHWA

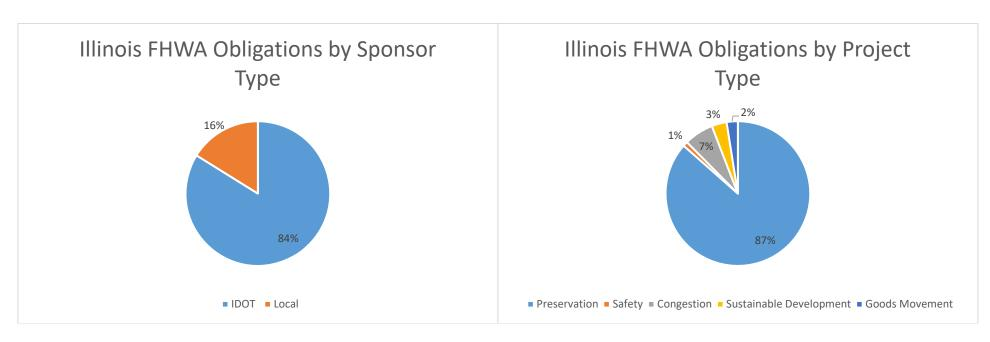
Of the \$510 million of the FHWA funds in Missouri that were obligated, \$399 million were for MoDOT projects while \$111 million were for local projects. Projects are categorized by main project type (preservation, safety, congestion, access to opportunity, sustainable development, and goods movement). While projects may contain multiple project types (i.e. preservation and safety), this analysis focuses on the main priority area of the project. In Missouri, \$236 million (46%) of projects were for preservation of existing system, \$13 million (3%) for operational and safety improvements, \$252 million (49%) for congestion improvements, \$8 million (2%) for sustainable development type projects (i.e. sidewalks, bike paths, etc.), and \$2 million (<1%) for goods movement projects. There were no obligations for access to opportunity projects. Approximately \$233 million were obligated for an I-55 capacity improvement project in Jefferson County, resulting in an unusually high percentage of funds being used for congestion improvement projects. In typical years, preservation projects make up approximately 70% of funds. The following two tables detail the breakdown by sponsor and by project type.





ILLINOIS - FHWA

Of the \$105 million of the FHWA funds in Illinois that were obligated, \$88 million were for IDOT projects while \$17 million were for local projects. Projects are categorized by main project type (preservation, safety, congestion, access to opportunity, sustainable development, and goods movement). In Illinois, \$91 million (87%) of projects were for preservation of existing system, \$1 million (1%) for operational and safety improvements, \$7 million (7%) for congestion improvement, \$4 million (3%) for sustainable development type projects (i.e. sidewalks, bike paths, etc.) and \$3 million (2%) for goods movement projects. There were no obligations for access to opportunity projects. The following two tables detail the breakdown by sponsor and by project type. AC funded projects are included in these totals since the projects were obligated. Federal funds will be converted at a later date.



FTA

Of the \$106 million of the FTA funds that were obligated \$104 million were for Bi-State Development, \$1 million were for Madison County Transit and \$1 million were for senior/disabled transit service providers. Projects are categorized by main project type (preservation, safety, congestion, access to opportunity, sustainable development, and goods movement). For FTA projects, \$98 million (92%) of projects were for preservation of existing system, \$2 million (2%) for safety improvements, and \$6 million (6%) for access to opportunity projects. There were no obligations for congestion, sustainable development, or goods movement projects. The following two tables detail the breakdown by sponsor and by project type.

