

Expressway
Principal Arterial

— Principal Arterial
— Minor Arterial

Major CollectorMinor Collector

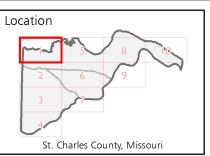
— Milnor Collecto — Local Road - - Planned Major Collector

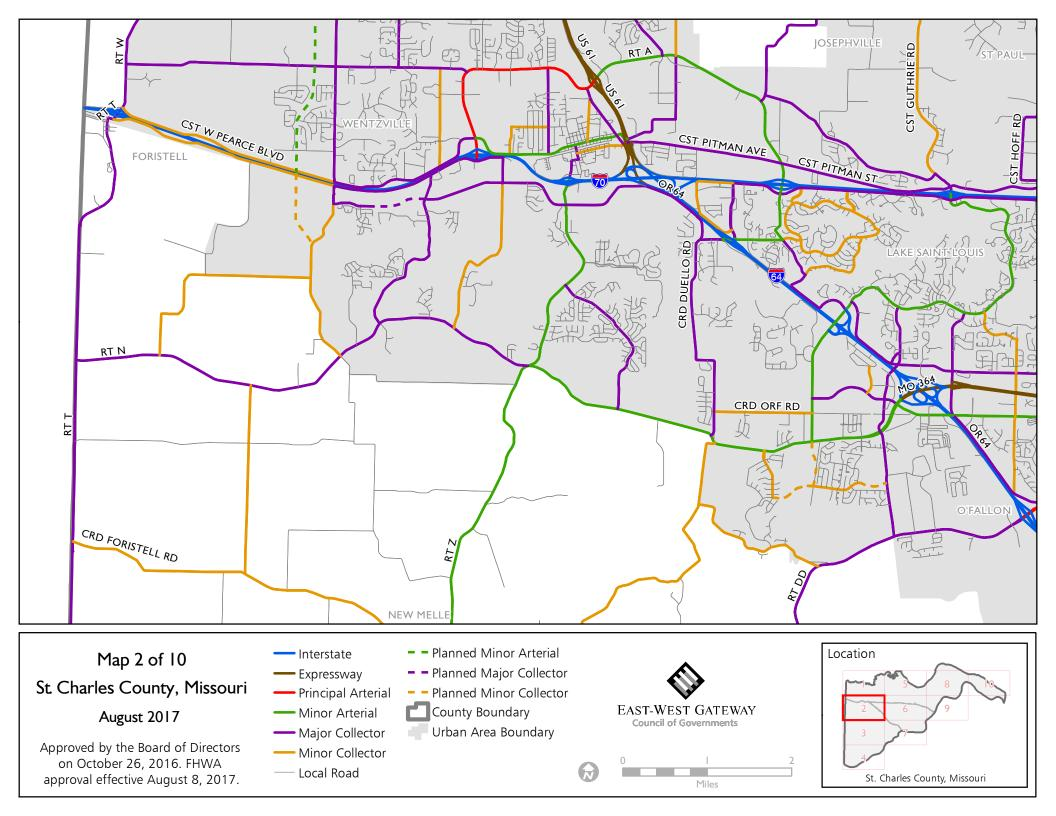
Planned Minor CollectorCounty Boundary

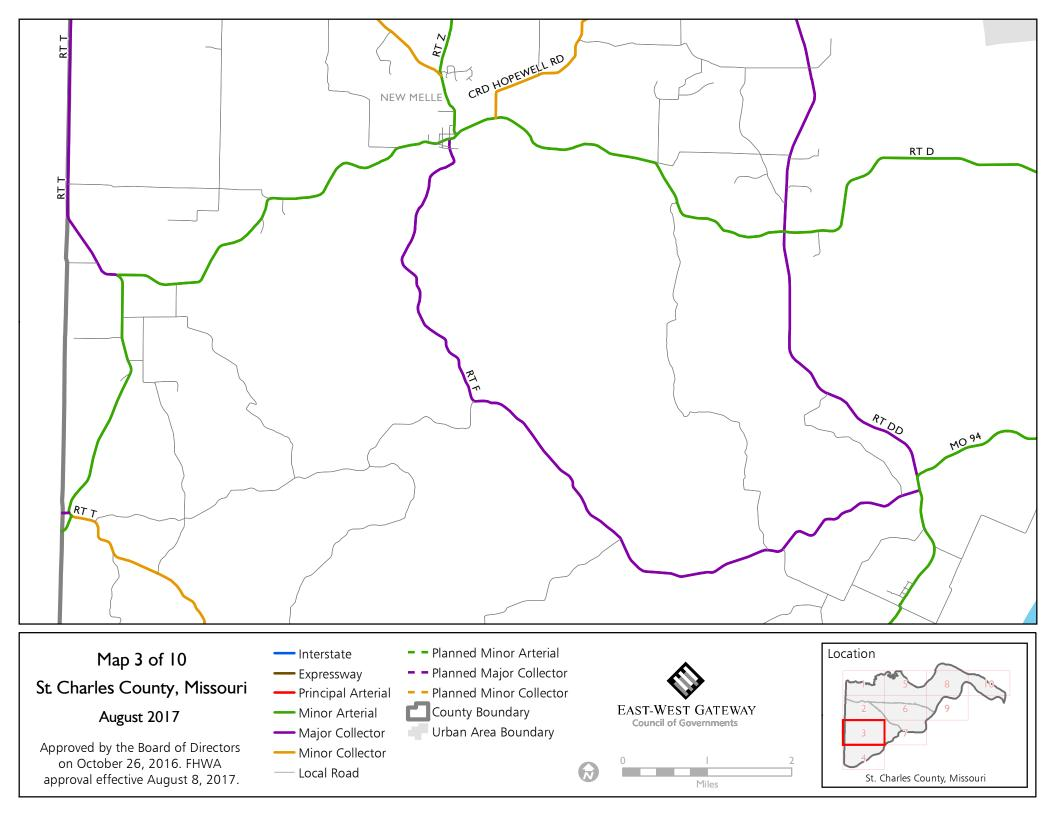
Urban Area Boundary

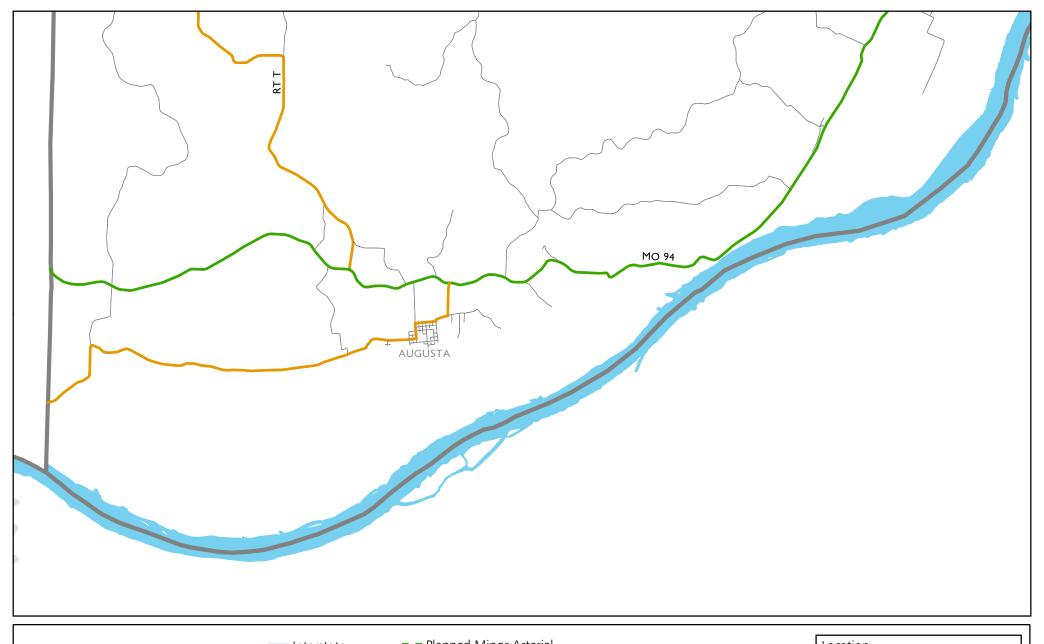


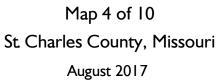














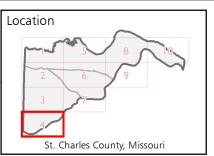
Local Road

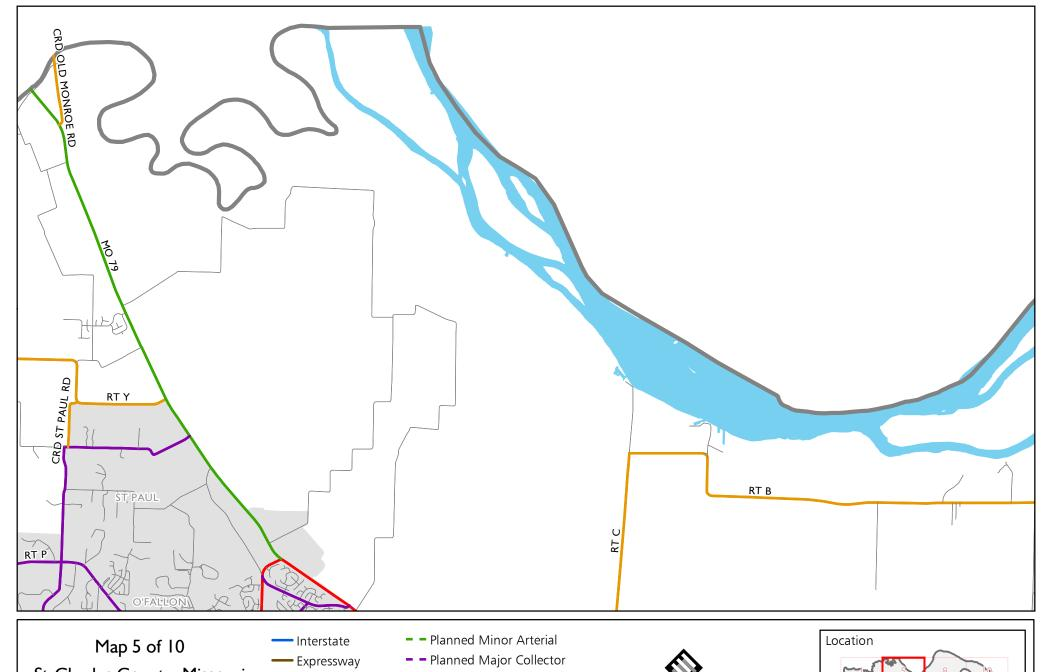
Planned Minor ArterialPlanned Major Collector

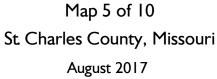
Planned Minor CollectorCounty Boundary

Urban Area Boundary









Principal Arterial

— Minor Arterial

Major CollectorMinor Collector

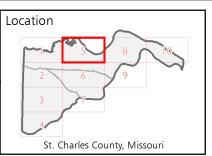
— Local Road

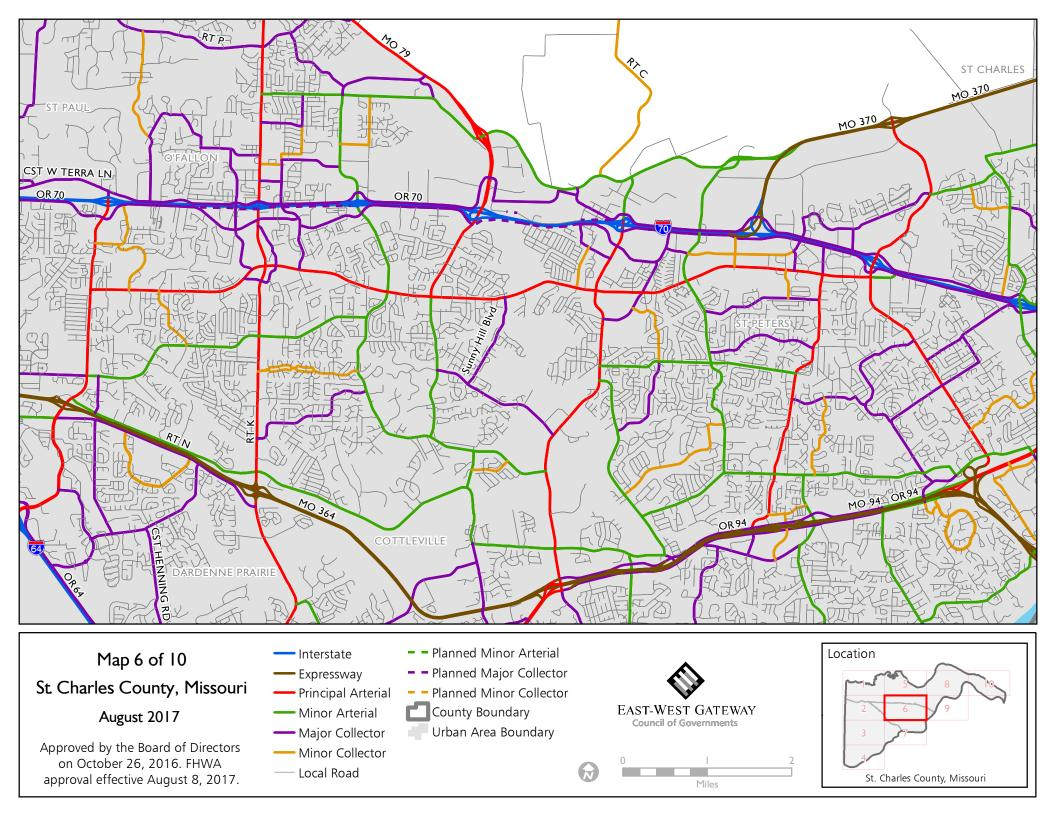
- - Planned Minor Collector

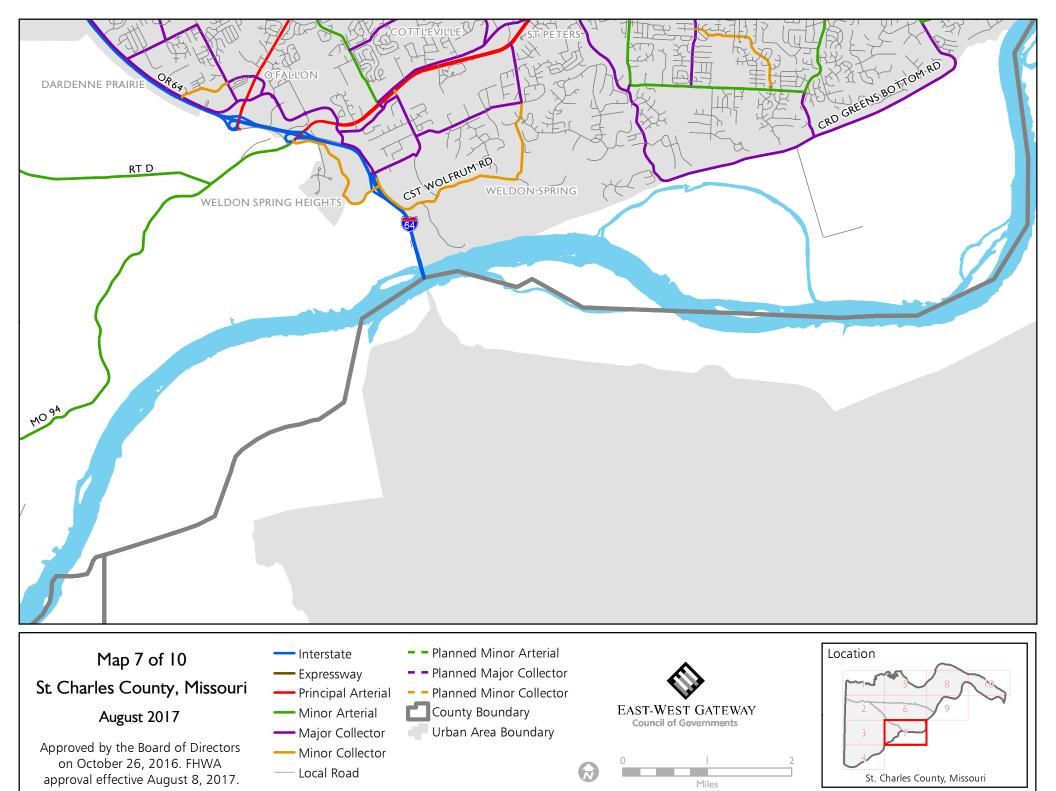
County Boundary

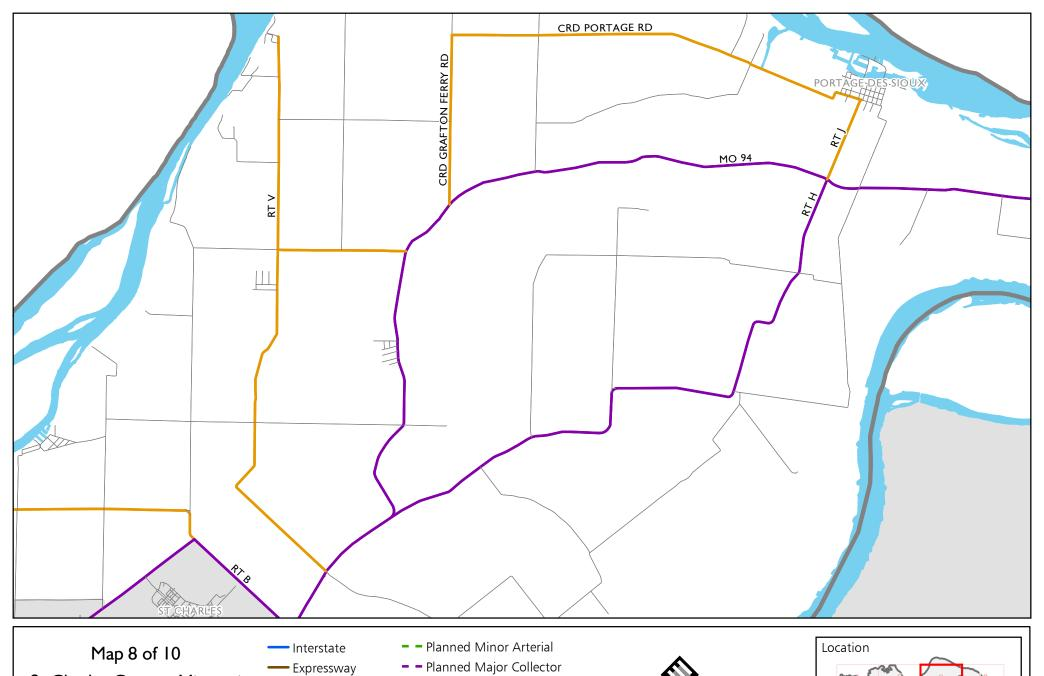
Urban Area Boundary











Map 8 of 10 St. Charles County, Missouri August 2017

Approved by the Board of Directors on October 26, 2016. FHWA approval effective August 8, 2017. ExpresswayPrincipal ArterialMinor ArterialMajor Collector

Minor Collector

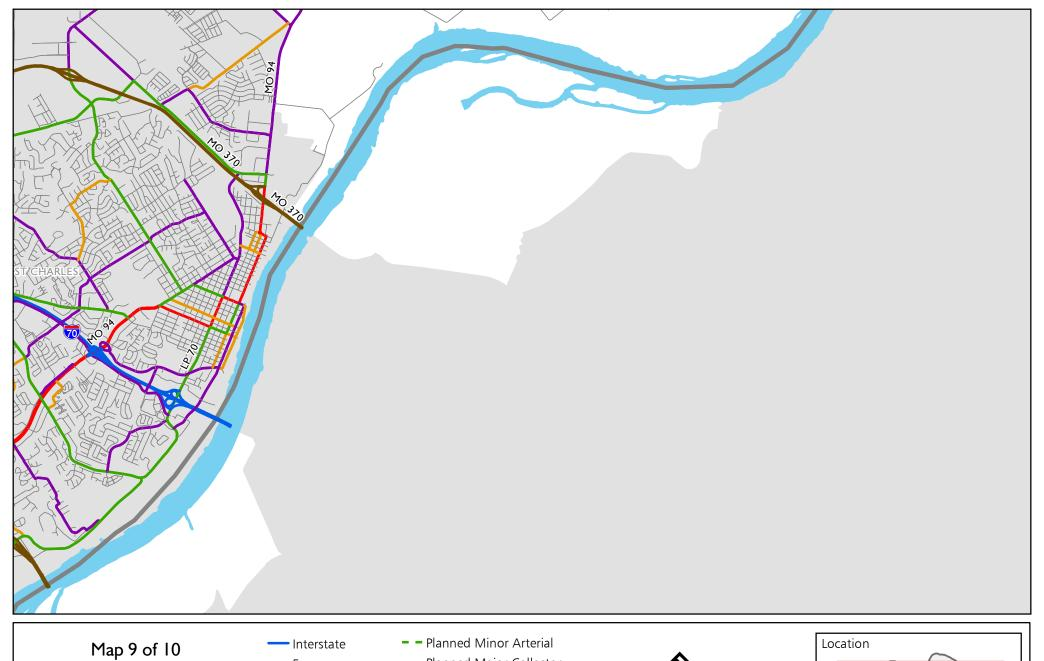
Local Road

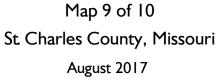
Planned Major Collector
Planned Minor Collector
County Boundary
Urban Area Boundary



Location

3
8
10
2
6
9
3
77
St. Charles County, Missouri





Interstate
Expressway
Principal Arterial
Minor Arterial
Major Collector
Minor Collector
Local Road

Planned Minor Arterial
Planned Major Collector
Planned Minor Collector
County Boundary
Urban Area Boundary

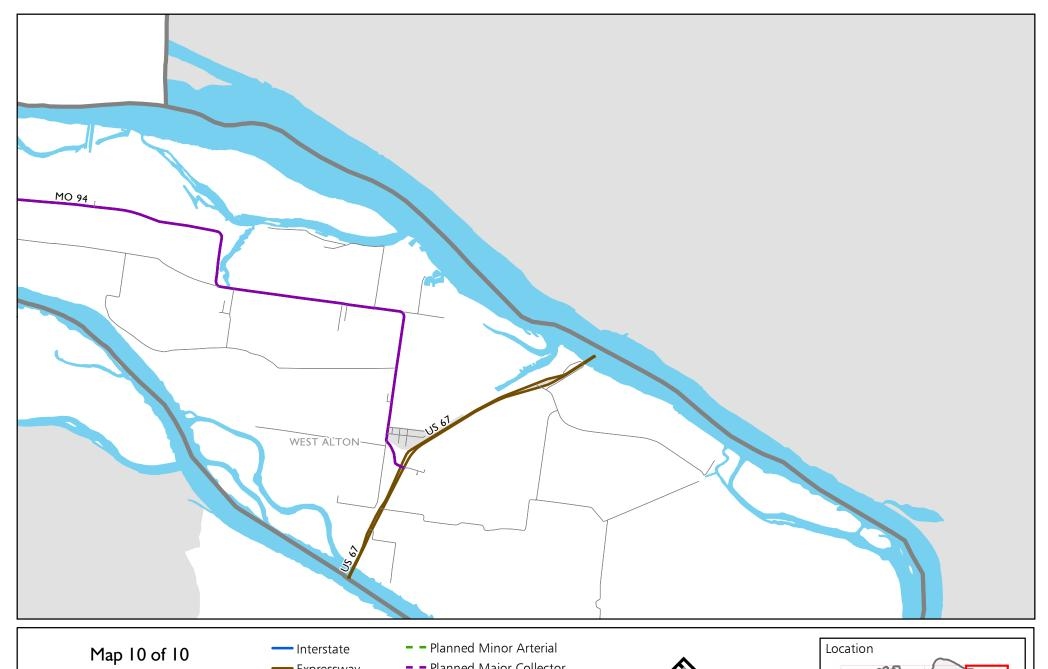


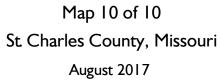
EAST-WEST GATEWAY

Council of Governments

Location

5
8
10
2
6
9
St. Charles County, Missouri







Local Road

- - Planned Major Collector
- - Planned Minor Collector
- County Boundary Urban Area Boundary





